



Chile travel g	uide
----------------	------

Chile travel guide		
_	Atacama and the north •	5
	Atacama Desert, Lauca NP, Arica, El Norte Chico Santiago and Central Chile 2	11
	Santiago, Valparaíso, Central Valley	•••
	Lakes and fjords 3	17
	Lake District, Chiloé, Aysén, Carretera Austral The Far South 4	21
	Torres del Paine, Punta Arenas, Tierra del Fuego Archipelago	
	Easter Island 5	25
	A Perfect Easter Island	26
	Beyond Chile Chile with Argentina, Bolivia or Peru	27
	Where to stay	0
	Atacama and the North Santiago and Central Chile	9 14
	Lake and Fjords	19
	The Far South Easter Island	23 25
Tailor-made travel	Easter Island	23
Our knowledgeable specialists	North to South	29
for Chile can work with you to	Patagonia Explorer	30
design a trip to suit you best. The right itinerary, the right balance of	Atacama, Patagonia, Easter Is & Uyuni salt flats	30
activity and rest, the hotels you'll	Coast to Coast across Argentina and Chile	32
most enjoy. These suggestions	Andean Circle	33
illustrate a few of the options, out of many. Contact us to create your	Deserts, Stars and Cultures Heartlands and Atacama	34
perfect trip.	Traditions, Food & Wine	34 35
For family travel see our	Wine Route of Chile	35
recommendations on page 27.	Chile, Bolivia and Peru	36
Small group journey		27
Join a convivial small group holiday.	Chile Odyssey	37
Selfdrive Chile		
Good options for confident drivers.	On the Road in the Lake District & Patagonia's Far Sout	
	Driving the Carretera Austral	39
Active Chile	Multi-active Chilean Lakes and Patagonia	40
Walking trekking and multi-activity in one of the best countries in the	Day Walks in Southern Patagonia	40 41
world for getting out into the wild.	Torres del Paine 'W' Trek	41
	Los Dientes de Navarino	41
	Chilean Expedition Lodges	42
1 01 4	Expedition lodges	43
Natural Chile	Wildlife of the Far South	4.4
Nature, local cultures, wildlife and bird watching.	Life in Chile	44 45
Ü	Birds of the Centre and the South	46
	The Birds of Chile	47
Fjord and lake cruise	es	
Spectacular cruising experiences.	Far South, Tierra del Fuego and Cape Horn	48
	Lake District, Chiloé and Aysén	49
	Lakes and Fjords	49
Antarctica and the So	_	
The ultimate adventure.	Antarctica and the South Atlantic   Choosing an Antarctic Cruise	51 52
	Choosing an Antarctic Cruise  Expedition ships	52 52
D (1 fee		
Practicalities When to visit Chile	E4 Travalling with Cardinary	r.
Guides, tours and travel	54 Travelling with Geodyssey 54 Making your booking	55 55

Hotel grades





# Welcome





02 A puma licks its paw (The Websters) 03 Museo Chileno de Arte Precolombino, Santiago 04 Sunday lunch, Explora Atacama

This brochure for Chile is another in our series of in-depth travel brochures for our destinations in Latin America and the Caribbean. In each our aim is always to provide you with a wide choice of travel and holiday ideas that bring out the best in each destination, so that you can pick the holiday that suits you the best.

In each destination we focus on the travel experiences that make that country special. We highlight the distinctive places to visit, ways to gain insights into local cultures and communities, the best opportunities to see wildlife, as well as great beaches and characterful hotels. There are different ways to travel too, from joining a small group with a knowledgeable local guide, taking local tours, or having the luxury of a private guide or driver all to yourself.

Also included in the mix we provide for our clients are special options like expedition cruises, adventurous walking, trekking, biking, rafting and watersports, and specialist wildlife and bird watching at all levels.

We bring all this together for you in a well-organised trip that makes the best use of your precious time and the budget you decide on. Our aim is to provide the best choices, excellent service, and outstanding value.

Geodyssey is not an ordinary travel company. We started life in 1993 and soon developed our own dedicated and personal style that many people seem to like. We have grown, but we are still a small team and we really care about each and every customer. Travel is our passion, and we want to share that with you. Each of us has travelled widely in our destinations (and beyond), so if one of us happens not to have been to a particular place we offer, the chances are that someone else on our team will have been there, probably several times.

When you are deciding where to go for your next holiday you'll want to turn to someone who really knows the area you'd like to visit. Our travel specialists for Chile have lived there or travelled the length and breadth of this wonderful country. We hope you will choose us to help you explore it and enjoy a warm-hearted Chilean welcome.

> Gillian Howe Managing Director

# **Flights**

55

BRITISH AIRWAYS

There are several ways to fly to Chile from the UK. By far the easiest and most popular is British Airways' direct service from London. All our tailor made holidays can be arranged to fit BA's schedule and the dates of our small group 'Chile Odyssey' are chosen to work with BA flights. BA also flies direct to Buenos Aires in Argentina and Lima in Peru: our tailor-made holidays combining Chile with those countries can also be tailored to fit BA flights.

We also offer all the other airlines who fly to Chile. You do not need to book your flights with us. You may buy them independently if you prefer.



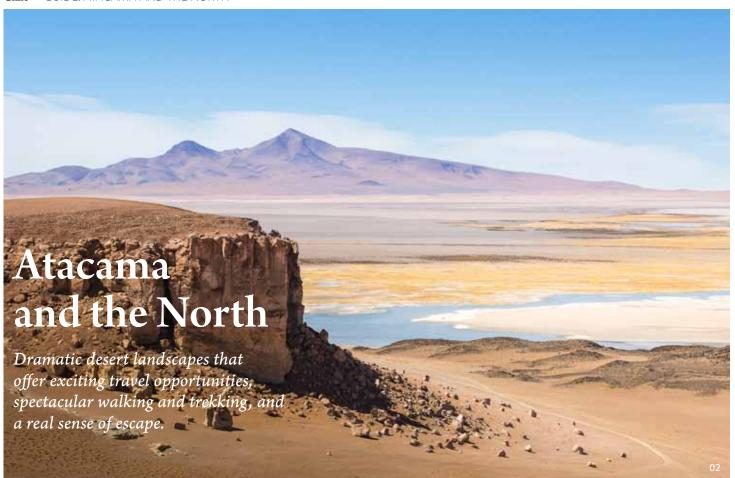
# Contact us

Geodyssey Ltd 116 Tollington Park London N4 3RB England www.geodyssey.co.uk

T: 020 7281 7788 F: 020 7281 7878 E: enquiries@geodyssey.co.uk







lying from Santiago your plane tracks the northward course of the Andes, cruising beside a spectacular procession of glistening peaks—ice-bound, severe and stark—that split the continent and divide Chile from Argentina.

Close to Santiago, the land runs down to the Pacific with enough water from the ocean air and Andean rivers for vineyards, farms and forests. Going north this soon turns to dry hills and scrub. From your aircraft window you see landscapes turning dusty and brown, crossed by fewer and fewer valleys of green.

Hundreds of kilometres pass beneath you and the earth has become arid and empty. A new chain of mountains has risen closer to the ocean, wringing every hint of moisture from the air and turning this into the Atacama Desert—the driest desert on earth.

# ATACAMA DESERT

You land in the Atacama Desert in an unassuming landscape of gravelly sands and rock at Calama, where a dusty mining town justifies an airport and a crossroads. The road to the east climbs to a rim of low hills that block the downwards escape of the few little streams that come from the Andes beyond, tipping them into a giant basin where they are at the mercy of the sun, evaporating their puny delivery of water into thin air and leaving a wide expanse of glistening salt flats.

The road passes a viewpoint above a fractured landscape of jumbled ridges and blistering sands that earns its name of 'Moon Valley'. Stop to stand on a dramatic overhang above the vast

desert views beyond, listen to the wind, and put yourself in one of Atacama's iconic photos. You descend to an almost miraculous oasis where a narrow stream from distant volcanoes arrives to support the settlement of San Pedro de Atacama.

San Pedro lay largely ignored in its desert setting until a couple of decades ago, when a hotel or two opened their doors to explorers and travellers, and the tiny mining village began to evolve into a base for its region. It is still a small patch of dusty streets radiating from a pretty square beside a thatched church, but its humble houses are these days adapted into a handful of cafés and bars, and little shops selling the bits and pieces that travellers buy.

Behind adobe walls and tucked away down country lanes lie beautiful expedition lodges designed by contemporary architects in response to their desert settings. Each offers its own blissful combination of nightly comfort and well-considered cuisine with daytime activity and adventure, exercise and exploration, yoga, spa and pool.

There is something remarkable to explore in every direction. The salt flats themselves (the *Salar de Atacama*) are stunning, stretching a sparkling white to far distant hills, with shallow lagoons reflecting dramatic dawn and sunset skies as flocks of flamingos feed. You can trek for hours into the Moon Valley, or its sister the Death Valley. Within reach of the village there are ancient cave settlements set in valleys of multicoloured rock, tracks into canyons for biking, and



# Atacama facts

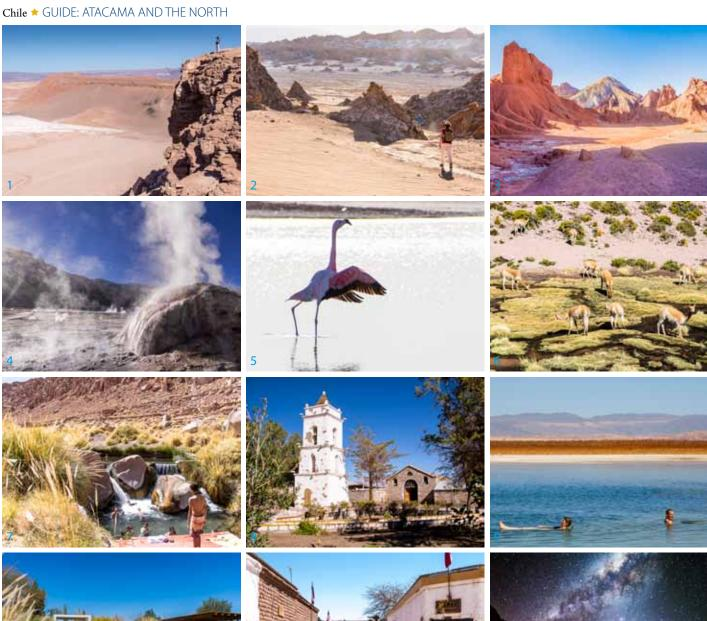
The Atacama desert covers almost the whole of northern Chile from La Serena to Arica, a continuous strip nearly 1600km long. The same desert conditions continue into southern Peru as far as Ica and the Nazca Lines

Some weather stations in the Atacama have never recorded any rain. Even at Arica and Iquique on the coast the annual average is just 1-3mm.

Atacama's hyper-arid climate can be traced back 200 million years. Nitrate deposits accumulated in the long dry climate brought a mining boom to areas inland from Iquique and elsewhere. 'Salar's alt flats are also characteristic of these conditions: Salar de Atacama just below San Pedro is the largest of several. The salt flats also contain lithium for the high density batteries that make cell phones and electric cars possible, Chile's latest hoom

The altiplanic or 'Bolivian' winter brings cold air over the Andes from the Amazon for 3-4 days in January or February. Occasionally it brings sudden rain: in February 2012 it brought flooding to San Pedro de Atacama. The desert bloomed.

01 Moon Valley at sunset, Atacama Fel 2 Tara salt 20



# Twelve things to do in the Atacama

# 1 Take in the views

Atacama's clear air landscapes are a perpetual amazement, an evolving array of distant mountains, high Andean volcanoes, wind-sculpted rock, scintillating salt flats, dramatic canyons, and altiplanic lagoons. This is the Kari Viewpoint.

# 2 Hike in the Wilderness

A hat, walking boots, plenty of water and a local guide are all you need to put yourself into empty wilderness of the **Moon Valley**, surrender to the void, and feel the 21st century flee from your mind.

# 3 Visit the ancients

Near the multicoloured **Rainbow Valley** ancient Atacameños carved rock art beside narrow sleeping ledges. The **Tulor fortress** dates from 800BC and was used to fend off the first Spanish to arrive in the area. In San Pedro the Gustavo Le Paige museum holds 380,000 artefacts gathered by a Belgian missionary, its displays cover the changing peoples of the Atacama from earliest neolithic times.

**4 Walk in a field of geysers El Tatio** is the largest geyser field in the southern hemisphere, third largest in the world, the highest in the world, and has 8% of all the geysers on earth. Statistics aside it's a remarkable sight—best seen very in the morning when the air is cold and the iets of steam are at their most dramatic.

## 5 See flamingos

They are beautiful and there are 3 at the Chaxa **Lagoon**: James's (palest pink, red legs, yellow bill with black at the very tip), Andean (dark pink on the lower neck, yellow legs), Chilean (grey legs, red feet, pink knees). Now you're a birder.

# 6 Watch wildlife and birds

Up in the Andean sierras above San Pedro there's just enough pasture for guanacos, rheas and viscachas. Ibis and waterfowl gather at high ('altiplanic') lagoons below perfect cone volcanoes, some tipped

# 7 De-wrinkle in hot springs

Springs from deep in the mountains produce little streams that being life to narrow canvons and valleys. The thermal pools at **Puritama** charge a modest fee-proceeds go to the local community.

# 8 Buy fruit in an oasis village

At **Toconao** mountain streams feed irrigation channels to flood each family's fields and orchards for 2 hours every fortnight to create an oasis in the desert. The adobe church of St Luke dates from the mid 1700s, its bell tower is made with cactus wood.

# 9 Float like a cork

The salt lake of **Laguna Cejar** is 7 times saltier than the sea: you can float as you read a book. 30km from San Pedro it's in biking range for the overactive.

# 10 Relax by the pool

For those in less need of exercise San Pedro's luxurious **expedition lodges** have gorgeous swimming pools and excellent spas. If you have been out all day in the desert they are just the place

# 11 Potter in San Pedro

**San Pedro de Atacama** is a bustling little village with a handful of streets with shops, cafes and bars, and lanes between secluded gardens. Ideal for a saunter after lunch or in the evening.

# 12 Wonder at a billion stars

The Southern Cross, the Milky Way, Orion's belt, all draped above you across the clear desert sky. Wrap up warmly to enjoy them and to see them at their best. Choose nights when the moon is not near its fullest. Enthusiasts at the **SPACE** observatory have set up the most telescopes for you to try. Book ahead with us to visit **ALMA** where the real science

Chile ★ GUIDE: ATACAMA AND THE NORTH



plenty of opportunities for walking, trekking, horse-riding-and even ballooning sometimes.

To the east of San Pedro runs a dramatic skyline of high volcanoes along the sierras of the Andes. Sixteen peaks, some near perfect cones, are above 5000m and the highest reaches

Venturing into the mountains on day trips from San Pedro (at much less extreme altitudes) you find high grasslands grazed by vicuñas and rheas, crystal clear altiplanic lagoons, windblown deserts with rocks eroded to fantastic shapes, fields of active geysers spluttering and shooting steam into the morning air, dramatic canyons, and rivers that tumble between pools warmed by hot springs.

As the sun sets your guide may take you to a perfect look-out (with an appropriate sundowner in your hand) before you make your way back to your lodge. After dinner and as darkness becomes complete you might visit one of the several astronomical observatories in the area. Some of the larger lodges have their own.

San Pedro makes a way point for trips into Bolivia, crossing the border on a road that winds through the Bolivian deserts to Uyuni and 4,000 square miles of pure white salt flats.

# EL NORTE CHICO

The Norte Chico, or 'near north', is the long expanse between central Chile around Santiago and the Norte Grande which holds the Atacama

800km from bottom to top, Norte Chico makes a long transition from the fertile central valley to the dry deserts. Its highlights are few.

La Serena is a colonial town (the second oldest in Chile) set back from a long, long beach served by a long, long esplanade of hotels that fill to overflowing after Christmas in the height of Chile's summer holidays. It sits at the mouth of the Elqui river, which flows from the Andes through a delightful valley of vineyards, orange groves, and fruit farms-a long swathe of green winding between its steep dry hillsides. The Elqui Valley is 'A cry of nature rising amidst the opaque mountains and the clear blue sky' in the words of the poet Gabriela Mistral.

Mistral, the first female Nobel laureate for literature, is honoured by a museum in the town of Vicuña. Not far from here are two spectacular astronomical observatories, Cerro Tololo and Del Pangue, that open their doors to visitors. There are several others further afield. Pisco brandy is a principal product of the region.



The dry pure Atacama air reveals night skies so clear that the moon is brighter than you ever saw, and stars come out in visible billions—the Milky Way swarming across the sky and constellations marked out like a textbook for the ancients.

The 66 antennas of the massive ALMA (Atacama Large Millimetre/submillimeter Array) project are perched out of sight across a high plain, feeding their signals down to a 'support facility' 30km from San Pedro where the astronomers actually sit. The Atacama skies are frequently so clear that Alma can achieve better resolutions than the Hubble.

You don't need guite so much equipment to become a star-gazer yourself. Several lodges have impressive astronomical telescopes, and local enthusiasts have set up their own collections of telescopes to show you stunning close-ups of the moon, views of planets that will make you gasp, twin stars, and other delights of the cosmos that are hidden in our skies at home but 02 High in the revealed in over 300 clear nights in each year. The Paranal Observatory, which has the European Very Large Telescope (precision polished with UCL O3 The Elqui Valley best reached by a long journey from Antofagasta. technology using robots made by Zeeko in Leicester) is







GEODYSSEY | CHILE T: 020 7281 7788

www.geodyssey.co.uk/chile

GEODYSSEY | CHILE

T: 020 7281 7788

www.geodyssey.co.uk/chile

LAUCA NATIONAL PARK

north-east corner.

for wildlife.

The extraordinary Lauca National Park lies just

beyond the Atacama desert, tucked into Chile's

Lauca starts at an everyday 3200m but rises to 6342m, making it one of the world's highest

Parinacota volcano, with three others over 6000m

are more volcanoes just over the border in Bolivia

and several peaks in the 4000s and 5000s. There

parks. Maximum altitude is provided by

including Pomerape, Parinacota's twin.

size dotted across a wide high landscape.

rain and mountain rivers. Chungara Lake is

The result is stunning. Immense snowy

volcanoes stand behind volcanic cones of every

Unlike Atacama, parts of Lauca are wet from

the highest lake, the interconnected lagoons of

Cotacotani are among the most scenic. They flow

underground to feed wetlands that are a magnet

numbers, armadillos and viscachas are plentiful.

Lauca's birdlife is particularly special, with

140 on the list, including key altiplano and high

plateau endemics. Good road access to much of

Despite the strong competition, Lauca could

regions, though it is one of its least visited. The

best access is from Arica on the coast or from the

Lauca Biosphere Reserve combines the Lauca

and Las Vicuñas parks and borders Sajama NP in

Squeezed between the ocean and the gigantic

sand dunes that are a feature of this coast (and

offer some of the world's best paragliding)

Iquique goes about its business with energy

claim to be one of Chile's most spectacular

Vicuñas, guanacos and huemules graze in

Pumas are present, but hard to find.

the altitude range is very helpful.

Uyuni salt flats in Bolivia.

Bolivia.

**IQUIQUE** 

# Where to stay in Atacama and the North

The stars of San Pedro de Atacama are its extremely stylish and thoughtful upper range lodges that provide expeditions into the area with toprate guides. Three have sister lodges in other parts of Chile (and now Peru and Argentina): these are the 'Expedition Lodge Collections' on page 43. There are other great places to stay in and around San Pedro. In other parts of the north there are good options, but nothing like these.





3km down a country road outside San Pedro, Alto Atacama is a contemporary upper range lodge with 42 quest rooms built in modernist desert style inspired by its secluded canyon setting.

San Pedro de Atacama

San Pedro de Atacama

Guests stay on an all-inclusive basis and choose from a long menu of daily excursions and expeditions including high Andes lagoons, salt flats, geysers, cave paintings and hot springs. The lodge also features a restaurant, bar, six small pools and a spa. Alto Atacama has its own open deck telescope for guests to marvel at the clearest skies in the world.



**Hotel Kimal and Poblado Kimal** 

Sister properties across the road from each other in San Pedro, Hotel Kimal and Poblado Kimal are good mid-range options. Both properties are built in adobe style in earthen colours in keeping with the local surroundings. Each hotel has its own small swimming pool and areas to relax, as well as offering some spa services. Hotel Kimal has the main restaurant for guests at both hotels. Poblado Kimal has 21 individual thatched cabins with private decks. Hotel Kimal has 19 more conventional rooms. Both are





**Altiplanico** MID-PLUS

# Just outside the village of San Pedro, Altiplanico has 29 adobe-style casitas with interiors in warm desert colours to a contemporary theme All the casitas have small individual terraces. Superior casitas have their



Hotel Arica faces the Pacific ocean at a beach 2km from downtown Arica. The hotel has 114 comfortable, brightly decorated rooms ranging from standard to cabañas, with some having ocean views.

restaurant with the option of alfresco dining looking out to the ocean.



Noi Casa Atacama **UPPER RANGE** San Pedro de Atacama

Noi Casa Atacama is located in San Pedro making it a great base for day excursions and for exploring the lively little town. All 29 rooms are set around its walled desert garden with a small swimming pool and are nicely decorated with white walls and local art and handicrafts. 18 suites are positioned with views to the pool and have a private covered terrace with an outside seating area.



neat, well-organised and efficiently-run.



El Terral

El Terral, in the village of Vicuña at the heart of the Elqui Valley, is set in secluded grounds within old adobe walls. It has 31 modern rooms. garden, swimming pool, spa and wellness centre, restaurant and great roof terrace with a bar and Jacuzzis. It is one block from the main square and the castellated Torre Bauer tower, and a 5 minute walk from Gabriela Mistral Museum. El Terral is also a convenient base for astronomy: 9km from the Mamalluca Observatory, and 18km from the more advanced Observatorio del Pangue with larger telescopes but only for smaller



# San Pedro de Atacama

own outdoor (as well as indoor) showers.

There is a swimming pool and large attractively planted areas to relax. Altiplanico's restaurant offers regional cuisine using local ingredients, and there is an outdoor fire pit for asado barbecues.



**Hotel Arica** 

The hotel has two outdoor swimming pools. There is a bar and a



**NH** Iquique MID-RANGE

to the city or out over the Pacific Ocean.

swimming pool, gardens and outdoor terrace.

Terrantai Lodge is a characterful hotel in the centre of San Pedro de

Atacama near the church and village square. Originally a 19th century

has been extended into the newer parts of the property. All the hotel's

artwork, textiles and handicrafts is made by local artisans.

house, the lodge has plenty of original Atacameño style and charm which

There are 21 rooms in total in standard and superior categories, connected

by narrow cobble-walled passages and connecting to a secluded patio

Tucked away in a quiet residential area by the sea, just 30min from the airport, the NH Iquique is a good option that avoids the bustle of the city. The hotel's 78 rooms are clean, spacious and modern in design with views

There are plenty of communal areas where guests can relax including a

numbers of visitors. Booking well ahead is recommended for both.

# Explora Atacama Tierra Atacama

**Expedition lodges** 

Awasi Atacama

San Pedro's top-end expedition lodges are a major reason to visit the area. See our 'Expedition Lodge Collections' feature on p43.

# **Worth a mention**

Cumbres Atacama San Pedro de Atacama Set in a large 8 hectare property, this high-end lodge has 60 spacious, beautifully decorated quest rooms, each with private terrace and outdoor shower. There are three swimming pools and a spa.

Hotel Q'Antati Putre A good base for trips into Lauca NP. 10 rooms with reasonable comfort,

around courtvard and garden. Some rooms have nice views of the valley. Mar de Ensueno La Serena

By the beach in La Serena and only 20 minutes from the airport, this well-liked seaside hotel has 50 rooms and 10 cottages.



and cosmopolitan style. The town expanded from fishing village to commercial hub in the nitrate boom that created the ghost towns of Humberstone and Santa Laura, both UNESCO World Heritage Sites.

# **ARICA**

The last town before the border, Arica marks the end of the coastal cordillera in a chunky bluff and 110m cliff known as El Morro where an 1880 battle saw this region pass from Peru to Chile. Local holidaymakers, surfing beaches, and docks that serve as Bolivia's access to the sea keep the

Human history stretches back nine thousand years here thanks to the two fertile river valleys of Lluta and Azapa which were settled by the ancient Chinchorro people, then by Tiwanakus, before coming under Inca control. Geoglyph drawings in the surface of the earth dot the valleys and in 1983 the burial site of 96 mummies was accidentally unearthed at the foot of El Morro, echoing smaller burial sites along the Pacific coast. The earliest mummies from the region predate their Egyptian counterparts by several thousand years.

An excellent Museo Arqueológico nearby in the Azapa Valley houses a collection of Chinchorro mummies, along with ceramics, tapestries and other artefacts from Chinchorro, Tiwanaku and Aymara cultures in the region. It is among the best museums in Chile.

Nake it happen	page
lorth to South	29
tacama, Patagonia, Easter Island and Uyuni Salt Flats	30
oast to Coast across Argentina and Chile	32
eserts, Stars and Cultures	34
eartlands & Atacama	34
hile, Bolivia and Peru	36
hile Odyssey (small group journey)	37
hilean Expedition Lodges	42
irds of Chile	47

03 Humberstone ghost town

# Route of the Geoglyphs

In the mountains beyond the green Azapa Valley above the coastal towns of Arica and Iguigue, the ancient 'Route of the Geoglyphs' takes you on an archaeological journey to a world dating back to 5000BC The most frequent types of geoglyph are geometric forms: circles, concentric circles, circles with dots. rectangles, crosses, arrows, parallel lines, rhomboids; also typical of early ceramics and textiles. One important image is the stepped rhombus, a staircase of stacked diamond shapes. Wildlife examples include llamas, alpacas, foxes, lizards, flamingos, eagles, gulls, rheas, monkeys, fish, dolphins and sharks

A frequently occurring image is a caravan of llamas, one or more lines of between three and 80 animals in a row. Another frequent image is that of an amphibian, such as a lizard, toad or serpent; in the Andean world all of these are divinities connected to water rituals. Human figures occur in the geoglyphs and are generally naturalistic in form; some are hunting and fishing, others have religious or sexual themes. The Lluta style from the coastal plains to 1400AD shows the body with a highly stylized pair of long legs and a square head, earlier forms in the Tarapaca region, have a forked crest and a body with concave sides.

Possible reasons for geoglyphs include cult worship and interpretations of solar alignments. One attractive interpretation is that they were drawn to guide llama caravans through the desert, showing where water and grazing could be found. Large llama carayans were reported by Spanish chroniclers but as yet no direct archaeological evidence of them has been found in

GEODYSSEY | CHILE T: 020 7281 7788 www.geodyssey.co.uk/chile

GEODYSSEY | CHILE

T: 020 7281 7788

www.geodyssey.co.uk/chile



Chile ★ GUIDE: SANTIAGO AND CENTRAL CHILE



he central zone of Chile, with its vineyards and rolling hills set between the Andes and the Pacific, separates cosmopolitan Santiago, South America's most orderly capital, and Valparaíso, its quirky opposite.

## SANTIAGO

Set stunningly against the backdrop of the Andes, Santiago is a colonial city, turned republican capital, turned modern metropolis—the cultural, economic and political hub of the country. Over 40% of Chileans live in its pleasant climate with easy escapes into the countryside, out to the beach in summer and up to Andean ski-slopes in winter.

There is lots to keep a visitor busy. Within the downtown area there is an excellent range of accommodation and restaurants with small boutique style properties springing up in the lively neighbourhoods of Lastarria and Bellavista.

The affluent zones of Providencia and Las Condes east of the centre also make a good base, well-served by the easy to use metro system.

Scattered across these central *barrios* are the country's best museums and galleries, including the principal national and contemporary art collections at the Palacio de Bellas Artes, the very special Pre-Columbian Art museum, and smaller private galleries.

For panoramic views of the city and mountains, San Cristóbal Hill is an essential stop. A funicular lift climbs through the various levels in the park, including a botanical garden, public swimming pools and eventually the terraced restaurant and cafe at the summit.

Back at ground level, Santiago's Mercado

Central was named one of the top 10 food markets in the world by National Geographic, with which we would agree.

The city's important political and church buildings are mostly set around and about the Plaza de Armas. Here you'll find the Metropolitan Cathedral, the National Congress, the present and former Supreme Court buildings, the City Hall, and Santiago's very grand Central Post Office.

You should also see the Plaza de la Constitution, a fine open space in front of the Palacio de la Moneda–the Presidential Palace that in 1973 had such a key role in Chile's history.

Santiago is a commercial city, some areas are downright dull, and sometimes its air becomes trapped and the NOx level rises. A quarter of a century of democracy has healed many wounds and life blooms warmly and with open arms, though fairly quietly, and with a very Chilean sense of good order.

# INTO THE CENTRAL VALLEY

Chile's lengthy Central Valley runs north/south between the Andes and the coastal hills that look out to the Pacific. This middle portion enjoys a Mediterranean climate in which agriculture—particularly viticulture—thrives. Rivers from the mountains cross the plain from east to west, and their valleys within the valley are the basis for Chile's wine appellations (see page 13).

Country villages, market towns, churches, fields, forests and vineyards dot the rolling landscape. Traditions are deeply felt, land-owning families hold strong sway, and life on the land is spartan and reserved.

# Eleven Things to See in Santiago

### 1 Palacio de Bellas Artes

A stonking beaux-arts building which houses both the national fine art museum, the oldest in South America, and the very good national contemporary art museum.

2 Museo Chileno de Arte Precolombino
One of the most exciting museums on the continent
with beautifully curated collections of astonishing
art from Chile's much overlooked pre-European

# 3 Museo de la Memoria

Outsiders only knew of Chile under Pinochet from afar. Little has prepared us all for such a direct confrontation with the inhumanity remembered here on the path to reconciliation. Not an easy experience but essential to appreciate how far today's Chile has come.

# **4 Cerro San Cristobal**

Take a cable car to escape the city streets for views of Santiago's stunning setting against the backdrop of the Andes. Its rival, Cerro Santa Lucia, also has great views.

# 5 La Chascona

Pablo Neruda's enchanting hillside house below Cerro San Cristobal. See box on p12.

# 6 Plaza de Armas

Santiago's Plaza de Armas is in the grandest style, flanked by cathedral, national museum, and city hall, and close to other important civic sights.

# 7 Mercado Central

A thriving, metropolitan fruit, vegetable and fish market beneath a canopy of iron and glass imported from England in 1868. A great place for local food, especially seafood at lunchtime.

# 8 Sculpture Park

Walk around 30 sculptures by Chilean artists in a peaceful riverside park.

# 9 Lastarria hip

Street stalls and shops for clothes, decor, collectibles and books. Cutting edge art at MAV Museum of Visual Arts. Ice-creams at 'Emporio La Rosa'.

# 10 360 degree views

Views all around the city from the viewing gallery at Sky Costanera—South America's tallest at 300m.

# 11 Eat local, think local

Try barros Luco (a beef and melted cheese sandwich) with mote de huesillo. Now do you understand what it means to be Chilean?

PINOT NOIR

CHARDONNAY

MERLOI

Synah Rate Cabernet Cabernet Spant S

SAUVIGNON BLANC

You can visit Valparaíso in a day from Santiago.

Another good option is to have lunch at a winery

It is also possible to connect from Valparaíso

Any keen birder should fit in a pelagic boat trip

from Quintero 45 miles north, one of the world's

On the Road in the Lake District and Patagonia's Far South 38

in the Casablanca Valley on the way from the

capital, spend that night in Valparaíso, and

for overnight flights back to the UK leaving

explore it properly the following day.

best open-sea birding experiences.

Coast to Coast across Argentina and Chile

Atacama, Patagonia, Easter Island & Uyuni Salt flats

Santiago airport.

Make it happen

Heartlands & Atacama

Wine Route of Chile

Traditions, Food and Wine

Chilean Expedition Lodges

Chile Odyssey (small group journey)

Birds of the Centre and the South

Multi-active Chilean Lakes and Patagonia

Andean Circle

Birds of Chile



### **VALPARAÍSO**

Some have said that Valparaíso is a 'Berlin' of Latin America. Around an hour and a half to the west of Santiago this quirky port on the Pacific is Chile's second largest city.

Valparaíso's bright-painted houses are stacked higgledy-piggledy on more than 40 hills around a broad bay. Like Berlin, it's a town that knows what life is for and how to enjoy it. Unlike Berlin, Valparaíso is all innocence.

The city's challenging topology, by turns inspiring and exhausting, creates a thousand little neighbourhoods and this seems to put its citizens in a permanently cheery state of mind. When we are all struggling just to get to the top of the street, then why shouldn't we give each other a grin and a pat on the back when we get there?

It also helps that this house is painted bright red, the one next door is yellow, and the neighbours opposite have painted theirs cornflower blue. And the sea below us is looking crystal clear today with jolly tugs parading back and forth to docks lined with toy cranes. We are in a permanent live-in-the-moment childhood.

Of course, the cars are ordinary saloons, Big Ears is not sitting behind the wheel, and Mr Plod has not rid the streets of every rapscallion. But where else would you find a supposedly serious city with 15 little funicular railways chugging up and down the hillsides? Built at the start of the 20th century and restored to former glory these little chaps are much the greatest way to gain some elevation. Otherwise, you take the steps and take your time-distracted by pots of flowers, arty murals, humorous signs, and cats curled on window sills as you puff past.

Visit the trendy area around the exit to the 'Concepción' funicular or the 'Peral'. Either marks the start of a flâneur's walk with lots to see, local street art, bars, cafes and corner shops.

Down at sea level there are some seriouslooking naval buildings, a proper port, and the commercial trappings believed essential for life today. There is a thoroughly straight-faced monument to a national hero who played a key role nearly a century and a half ago in the threeway War of the Pacific with Peru and Bolivia: Arturo Prat.

Valparaíso has made money from time to time, and around the hills there are marble mansions and fine houses. Some are museums, and some are boutique hotels. The greatest concentrations are scattered across Cerro Alegre, Cerro Concepción and Cerro Florida. Paseo Atkinson has a fine terrace that would do nicely in Harrogate or Bath, but with the advantage of a gorgeous view over a Pacific bay and a lot more sunshine.

There is plenty that is ramshackle and unkempt. The lavish investment programme that spawned the city's UNESCO World Heritage status only went so far. But a thriving arts community overflows onto the street, not only directly in the quantity and quality of street art (for which Valparaíso is unrivalled) but also in the sound of a cello wafting from an upstairs window, a street juggler, and a pair of actors rehearsing their lines in the park.

Pablo Neruda, poet, diplomat, Nobel Laureate and sensible man, was very fond of Valparaíso. He created a particularly enviable home here: 'La Sebastiana' (see box).



# Pablo Neruda's houses

communist, Nobel Laureate, presidential nominee, and lover of the good life, created three special houses to eniov with his partners and friends. They have been scrupulously restored and opened to the public with the poet's presence vivid in them all.

Built for his lover (its name means 'the girl with the wild hair') on a scrap of wasteland on the side of San Cristobal Hill in Santiago's bohemian Bellavista district. Initially a romantic hideaway from his marital home in the city, La Chascona became the new couple's home where Neruda lived from 1955 until his death in 1973 The house was designed for sharing and Neruda filled it with inspirational objects, art and curios. It invites travel, surreal dreams, love and bonhomie.

# La Sebastiana

An escape from Santiago, especially at New Year, La Sebastiana's terraces look out across Valparaíso, with a tower where the poet could survey the bay like a ship's captain. Bought as a part-built shell and completed (with a great house-warming party) in 1961, the house figureheads, and much else.

The most extravagantly poetic of Neruda's poetic houses, Isla Negra was a long 20 years in the making. A stone cabin bought in 1938, was not enlarged until 1943-45 when Neruda was a busy communist senator shortly before he had to flee into exile. Not until a OS Casablanca decade after his return in 1952 did the house reach its final spell-spinning form; gypsy carayan becomes Of Barrels of French oak railway carriage becomes sailing ship, boudoir, look-out, seafarer's bar-a house that bursts with ideas

The great Chilean poet, humanist, diplomat,

# La Chascona

has many nautical allusions including several ship's Isla Negra

# Wine

ine wine is made in Chile as far north as Elqui and beyond in Atacama, right down to Osorno in the Lake District and beyond to Malleco. But it is the Central Valley's Mediterranean climate, coupled with a greater adoption of organic and sustainable practices, precise irrigation, and cutting-edge vinification overlaid on traditions that extend back to the 19th century, that makes its regions the most important.

Chile's wine appellation is based on the east-west valleys of Andean rivers. The easiest to reach from Santiago are the Maipo, Casablanca, and San Antonio & Leyda valleys. Not much further are the Aconcagua valley to the north and the Cachapoal and Colchagua valleys to the south.

The best times to visit are during the growing season from September to February and the *vendimia* harvest season from March to May. Seasons vary by a few weeks between regions and year to year.

The return of democracy in the 1990s brought a leap forward for Chilean wine after years of stagnation at the hands of the old landed families. It also attracted foreigners: Miguel Torres, Rothschild, Marnier Lapostolle and others who brought a focus on matching the right vine with the right

Although fully a third of production is Cabernet Sauvignon, Chile's signature grape is Carménère-whose vines were considered to be Merlot until properly identified in 1994. Merlot itself, Syrah, Pinot Noir, Malbec and Carignan complete the picture for reds.

For whites, the dominant grape is Sauvignon Blanc, at times alongside or jumbled with Sauvignon Vert and Semillion, followed far behind by Riesling, Viognier, Gewurtztraminer and some others.

# WINERY VISITS

Our recommendations from the wineries that offer visits. All are visited in our Wine Route of Chile tour on p35

# Maipo Valley

### Viña Perez Cruz

One of the latest in the Valley with its first reds in 2002, and very much the exciting newcomer. The winery has stunning contemporary architecture in local timber, sustainable processes including gravity flow, and an innovative cellar.

## Viña Santa Rita

Multi-award-winning Viña Santa Rita played a role in Chile's liberation when Bernardo O'Higgins and 120 troops took refuge here, remembered in the '120' label well-known in the UK. The visitor museum has an inspiring collection of artefacts from Chile's indigenous cultures, with descriptions of their customs, and some stunning Inca gold and Mapuche silver works.

# Colchagua Valley

# Casa Silva

Casa Silva is one of the oldest in Colchagua and follows tradition. Its cellars, created by the Silva's forebear who came from Bordeaux in 1892, are among the most beautiful in Chile. The family's passion for their terroir, their concern for the details of wine making, their use of Colchagua grapes alone, and their commitment to future generations are evident everywhere. They achieve a unique distinctive character to each vintage.

An established winery that has recently shot to prominence, with awards both for its wines and its tours.

### Casa Lanostolle

Opened in 1994 and already one of Chile's most highly-regarded wineries, Lapostolle's 'Chilean by nature, French by Design' strapline reflects the pairing of Colchagua's climate and soil with the long traditions of the Marnier family of Grand Marnier. The aspirational winery's sculptural architecture blends function and design. Its three vineyards cover 370 hectares for varietals of Sauvignon Blanc, Chardonnay, Cabernet Sauvignon, Merlot, Carménère and Syrah.

In cool contrast to Lapostolle, this quixotic winery combines feng-shui principles and gregorian chants in the cellar with level-headed adherence to sustainable processes—gravity-flow, etc. Its steepest hillsides, some more than 45 degrees, produce their finest grapes which contribute to their 'Montes Alpha M', 'Montes Folly', and 'Purple Angel' labels.

# **Casablanca Valley**

## **Matetic Vineyards**

The avant-garde Matetic showcases its architecturally sophisticated cellars and adherence to an 'equilibrium' theme promoted in its EQ label.

# Kingston Family Vineyards

A homely winery, with a lovely terrace for lunch with views over

# **Central Valley appellations and their notable wineries** ■ Colchagua The heart of Chilean wine. French traditions.

big name producers. Primarily known for Cabernet Sauvignon, but also Carménère Concha y Toro Santa Rita

Aquitania Altair (Cachapoal Valley) El Principal Undurraga

World-class Cabernet Sauvignon, Merlot, Carménère and Syrah and good whites closer Casa Silva

Neyen de Apalta Casa Lapostolle Casa Colchagua Neyen de Apalta Clos Apalta Viu Manent Cono Sur

# ■ Casablanca

Award-winning whites and new wave

Emiliana Matetic Casas del Bosque Loma Larga Kingston Family Loma Larga William Cole Veramonte

# ■ San Antonio & Levda

Coastal valleys producing predominantly white European style wines. Grapes include Sauvignon Blanc, Riesling, Viognier, Chardonnay. Some Pinot Noir also.

# ■ Aconcagua

Beautiful scenery, fantastic higher altitude

13

Errazuriz Von Siebentha

# **■** Cachapoal Reliable reds, best for Carménère

GEODYSSEY | CHILE T: 020 7281 7788 GEODYSSEY | CHILE www.geodyssey.co.uk/chile T: 020 7281 7788 www.geodyssey.co.uk/chile

# Where to stay in Santiago and Central Chile

Santiago's new wave of hotels includes some very stylish contemporary and boutique properties. There is also a good selection of more affordable hotels with plenty of character and charm. The best choices in Valparaíso are those in older large houses and mansions renovated by enthusiastic owners. Architect-led winery hotels and relaxed country house properties in the Central Valley complete a very varied picture.



The Singular TOP RANGE

Located in Lastarria, the fashionable bohemian heart of downtown Santiago with plenty of local trendy shops, restaurants, bars and cafés. This top range hotel has 62 beautiful rooms, stylishly decorated in a restrained contemporary style, all equipped with en-suite bathrooms with marble features

The hotel's award winning restaurant is well worth a visit. It specialises in classic French cooking techniques but using local Chilean produce. Be sure to take the lift up to the stylish rooftop bar and pool area.



Le Reve Boutique Hotel

Located in the district of Providencia, Le Rêve Boutique Hotel is in a bustling part of the city close to restaurants, bars, theatres and some popular touristic attractions. The hotel has French inspired décor throughout and succeeds in creating an upmarket, homely charm. Some of the 31 rooms have a pretty private balcony or larger terrace and there is a courtyard garden. Le Rêve's open-hearted welcoming style includes a comfortable lounge (pictured), honesty bar and a characterful kitchen open to guests at night for complimentary snacks, coffee and juices.



**Solace Santiago** MID-PLUS

Solace Santiago is a modern, arty hotel located in the Providencia district. The hotel has 108 rooms in total in suite or superior room categories. All rooms are spacious, clean and modern in design featuring black and white photographs showcasing Chile's stunning and varied landscape. Guests can enjoy the Zafferano Restaurant located on the ground floor, a bar with roof-top terrace, and the gym and outdoor pool.



Ismael Hotel **UPPER RANGE** 

Ismael Hotel is a modern boutique hotel in easy walking distance of the Museo de Bellas Artes and the hip Lastarria neighbourhood, facing the Pargue Forestal. Many of the 44 rooms have lovely park views. Rooms have air conditioning and wifi. There is a small plunge pool on the roof. A

There is no restaurant in the hotel but there is plenty to choose from nearby, and the friendly front desk staff will help with suggestions and

cafe bar serves coffee and breakfast all day.



Hotel Plaza San Francisco

MID-PLUS

Plaza San Francisco is a traditional-style hotel conveniently located in downtown Santiago, within walking distance of its principal tourist sites. There are 146 rooms (standard, superior and junior suite) all with wifi, cable TV, hair dryer, safety box, mini-bar and air conditioning. There is a very good restaurant serving modern food with Chilean ingredients. There is also a small fitness centre with a gym, sauna and heated swimming



UPPER RANGE Hotel Neruda Express MID-RANGE

Hotel Neruda Express offers quests a comfortable stay in Santiago. Rooms are clean and simply decorated and well equipped with air conditioning, central heating, cable TV and wifi.

The hotel is located in El Golf, the modern, business neighbourhood of Santiago, within walking distance of plenty of shops, bars and restaurants. The hotel has a communal dining room where buffet breakfast is served.



Hotel Magnolia UPPER RANGE

Newly redeveloped from a 1920s mansion, Hotel Magnolia is a significant addition to the city, close to Cerro Santa Lucia in the historic 'El Centro' area at the heart of Santiago. The 42 well-equipped superior rooms and junior suites have a calm restful ambience with clean soft lines and neutral tones. The entrance, bar area and restaurant, which serves Chilean dishes, exude a genial elegance and make wonderful use of the building's original architecture blended with sure-handed avant garde flourishes. One of the best choices in the city.



**Altiplanico Bellas Artes** 

Set in an old house dating back to 1909 and renovated into a 24 room boutique hotel. Altiplanico Santiago is designed in a contemporary modernist style throughout worked around some of the building's original features. The hotel is located in the Bellas Artes district, the cultural and artistic centre of Santiago. Guests stay on a bed and breakfast basis. There is a nice breakfast room but no restaurant although there are plenty in



**W Santiago** Santiago TOP RANGE ocated in the Las Condes district of Santiago this trendy, upmarket hotel

has a rooftop pool with views over the city.

Torremayor Santiago A good value mid-range hotel in Providencia. Rooms are spacious and simple in design and the hotel features an attractive rooftop pool. Hotel Fundador Santiago

A good, centrally located property comprising 147 pleasant rooms. Altiplanico Cajon del Maipo Cajon del Maipo MID-PLUS A charming hotel set in lovely grounds by the Maipo River in Chile's

Central Valley. Guests stay on a full board basis. Hotel Santa Cruz Plaza Colchagua Valley Overlooking the main square in the town of Santa Cruz in a colonial style building. A good base for exploring the Colchagua Valley.

Hotel Vina la Playa Colchagua Valley An intimate hacienda style country hotel in the Colchagua Valley surrounded by 250 hectares of vineyards. Just 11 rooms.

Cava Colchagua Colchagua Valley One of the Valley's most unique hotels situated on the outskirts of Santa Cruz town. Some rooms are made from large 100 year old wine barrels!



**Lastarria Boutique Hotel** 

Located in a guiet street downtown in the bohemian neighbourhood of Lastarria, this boutique hotel is set in a former private residence dating back to 1927. The hotel's décor mixes art deco touches and modern art pieces with the original features of the house including a marble staircase. All the rooms are well equipped with air conditioning and heating, cable TV and iPod docking stations. The hotel has a restaurant, spa room and an outdoor terrace which overlooks the garden and small swimming pool.



Casa Higueras

UPPER RANGE



TOP RANGE

Set in a restored mansion in Valparaíso's hillside Cerro Alegre district, Casa Higueras is a sophisticated, boutique hotel with 20 stylish guest rooms. The hotel is elegantly decorated throughout and features a pool and charming outdoor seating area with great views across the bay of Valparaíso. The guest rooms are decorated differently and vary in size, with some having private balconies. The hotel's Mar Alegre restaurant offers alfresco dining and is well worth a visit. It specialises in seafood dishes using regional ingredients.



Palacio Astoreca

TOP RANGE

Perched on a hillside in the heart of Valparaíso near the El Peral lift and Palacio Baburizza Museum, Palacio Astoreca is a restored mansion dating from 1923. It is now an upmarket boutique hotel with 23 stylish rooms, all uniquely decorated in an elegant style blending the charm of the house with contemporary features. The hotel has a basement swimming pool, hot tub, massage room and offers other spa facilities. There is a piano bar, library, wine cellar specialising in Chilean wine, and a terrace offering lovely views over Valparaíso bay-a perfect spot to watch the city's New Year's Eve fireworks. Some rooms have great views of the city.



MID-RANGE Casa Real Santa Rita

Hotel Casa Real lies within the Santa Rita winery in the Maipo Valley just south of Santiago. It is one of the closest vineyards with accommodation to the city centre. There are 16 recently renovated neoclassical style rooms, with views over the winery's magical gardens or swimming pool. The 40 hectare Italianate grounds have a small lagoon attracting water birds, and the two restaurants offer high quality food set within the main house or outside in the gardens. Tastings can be arranged at the attached cellar. whilst all rooms come with a complimentary bottle of the house wine.



TOP RANGE

La Casona Matetic

TOP RANGE

Casablanca Valley

10 comfortable traditional-style rooms each named after a grape variety grown at the Matetic vineyard. La Casona is a 1900s style hacienda. around a formal garden, set within the winery's spacious grounds with a swimming pool for guests of the hotel. Guests stay on an all-inclusive basis with all meals and a tour of the wine cellars at Matetic. There are several trails for walkers. Matetic is in the Casablanca Valley west of

Santiago, approximately 1 hour's drive from the international airport

making this an excellent choice before or after an international flight.



Hotel Fauna is perched on the edge of the western section of Cerro Alegre

served by the Reina Victoria funicular and only 5 minutes away from the

city centre. The hotel is decorated in a quirky, funky style in keeping with

the street art and bohemian feel to Valparaíso. The hotel has impressive

views over town, Valparaíso's iconic hills and the bay. All rooms are

nice and well equipped but the views in the Superior and Suite room

categories make them worth the upgrade. The best views are from the top

Noi Blend Colchagua MID-PLUS

Colchagua Valley

**Hotel Fauna** 

floor restaurant, bar and terrace.

North of the town of Santa Cruz, Noi Blend Colchagua is a converted country hacienda. The rooms are individually designed in a modern style, with a private terrace looking to the gardens or the swimming pool. The hotel has the 'Blend' restaurant on site which has an attractive patio terrace with views over the surrounding countryside. It serves local and international dishes and has an extensive wine list.



Vina Vik Chile

Viña Vik Chile is an ultra-modern, avant-garde style hotel and winery located on a hilltop. The 22 rooms and suites look to the Colchagua wine valley or the Andes mountains. All the bedrooms are creatively designed with floor to ceiling windows to maximise the fabulous views. The hotel can arrange excursions for guests along the walking or mountain biking trails through their grounds, and there is the option of wine tastings at their vineyard.



**Lapostolle Residence** 

TOP RANGE

Colchagua Valley

Lapostolle Residence was opened in 1994 by Alexandra Marnier-Lapostolle, a member of the family behind Grand Marnier liqueur. The architect designed the main hotel building to resemble sections of wine casks. The hotel offers high quality cuisine with top level accommodation within one of Chile's best known fine vineyards: Clos Apalta. There are lots of areas to sit and enjoy spectacular views across the valley. Lapostolle Residence is a Relais & Châteaux member.

GEODYSSEY | CHILE

T: 020 7281 7788


www.geodyssey.co.uk/chile

GEODYSSEY | CHILE

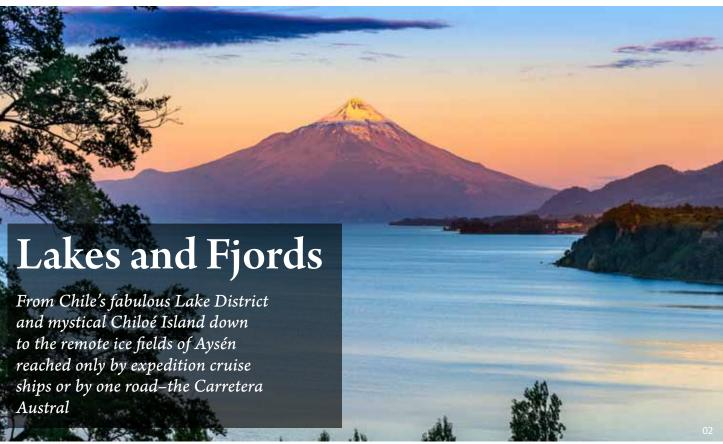
T: 020 7281 7788

www.geodyssey.co.uk/chile

TOP RANGE



Chile ★ GUIDE: LAKES AND FJORDS



hile's beautiful Lake District is a land of forests and lakes, dairy farms and small towns in an alpine landscape below snowy volcanos.

They call the Lake District the 'Gateway to Patagonia. Patagonia begins where the Andes almost meets the sea east of Puerto Montt, and continues for a thousand miles of wild, rugged nature crumpled by mountains and incised with fjords with no large towns until the modest Punta Arenas in the far south.

# **LAKE DISTRICT**


Long lakes lie between fingers of mountains and major volcanoes either side of the jaggedy line that marks the border with Argentina.

Settlers recruited from Germany, Switzerland and Austria brought an alpine feel to 'lake districts' on both sides of the national border. Both are part of the heritage lands of Mapuche peoples, which extend from the Pacific to the Argentine pampa.

Conguillío NP in the north surrounding Llaima volcano (3125m) has a lot of hiking options and skiing, but the heart of the area lies between the towns of Pucón and Puerto Varas.

Pucón is a full-blown adventure capital with every outdoor activity in the book. There are

extensive trails for moderate walks through national parks, challenging treks to volcanic craters, kayaking on serene lakes and rafting down tumbling



rapids. There's mountain biking, paragliding, parachuting, flights over volcanoes in light aircraft, zip-lining, rock-climbing, rustic hot springs and silken spas. And skiing, snowboarding, dog sledding and snow-shoeing. And parasailing, jet-skiing and stand-up paddle boarding. There's more, but let's stop at that for

Puerto Varas, which looks across a beautiful lake to the stunning perfect cone of Osorno Volcano, is more sedate and less all-out (though there are lots of hiking and rafting options) and connects well with other good things.

From Puerto Varas you can sail across three lakes to reach Argentina on the other side of the Andes: the 'Lake Crossing'. See pages 33 and 49.

Down the road at Puerto Montt there are good flight connections, a dock for cruises departing for the remote fjords of Aysén, and a ferry to the extraordinary island of Chiloé.

The large island of Chiloé has steered its own course, separate from the mainland though not isolated. Here the Spanish colonists mixed with the established Huilliche and Chonos communities and together they evolved Chiloé's distinctive culture, which blends them all.

There is plenty of fishing and a countryside that thrives in Chiloé's Scottish climate, and together they support little communities along the inland coast on the Golfo de Ancud.

The island's first capital, Castro, was founded in 1567 and for a while was the world's southernmost city. Colourful timber homes are set on hilly land around a bay, whose waterfront



# The Road to the South

The iconic Carretera Austral winds south for 1240km from the northern edge of Patagonia into a land of forests, snow-capped mountains, fjords, islands, glacial streams, and swift-flowing rivers

The road has helped to open Aysén to adventurous Chileans and these days Aysén has become one of the most talked-about parts of Chile. New lodges are opening up (including some that are very special), new trails are being established, and adventure companies are setting up shop for hiking, biking, rafting, kayaking and other lovely things

Such a sparsely populated region is not well served with public transport so exploration is best done independently with a hire car, or from the water on an

Flights arrive daily into Balmaceda from Puerto Montt or Santiago, whilst expedition cruise voyages (see page 49) sail from Puerto Montt down the Gulf of Ancud between the mainland and Chiloé and onwards to the south into a glorious complex of channels, remote islands and untouched fjords.

The Carretera Austral comes to a halt as a single track unpaved lane shortly after Villa O'Higgins, squeezed between the Southern Ice Field and Argentina. Adventurous travellers journey beyond by ferry then foot, horse or bike to Lake Desolation in Argentina, Fitz

Standout highlights of many along the route include the San Rafael Glacier, Lago General Carrera (Chile's largest lake) and its Marble Caves, the Baker River (Chile's largest river) and a succession of National Parks from Queulat to Bernardo O'Higgins helping to Lake District | safeguard the wilderness



is lined with hugely picturesque palafito houses on stilts over the water for fishermen to tie up to, landing their catch straight into their back room.

The Jesuits established a circuit of churches to tend to the island's small communities. Their builders created a homely architecture of timber finished with wood shingles. 16 of the surviving 60 wooden churches, built without nails, are now collectively a UNESCO World Heritage Site.

The island's blended heritage has produced a vivid oral folklore of goddesses, evil forest dwellers, witches disguised as owls, snakes that bring fatal coughs, and a beauty that dances on the shore to indicate whether there is much fish around at the moment.

# **NORTHERN PATAGONIA**

Northern Patagonia begins as it means to go on, with a wilderness that is even now barely penetrated, such are the obstacles of its intricate mountain topography. The valleys are all deadends, the mountains all tangled. The high Andes is governed by immense ice fields, together the third largest weight of ice outside the poles, their glaciers and waterfalls descending to deep fjords and sea channels.

Aysén, the Chilean region that covers almost all Northern Patagonia, is an extraordinary world of wild nature, with just a few settlements, some populated more from Argentina over the Andes than from north or south in Chile.





Huge areas are protected by Pumalín and Corcovado national parks, which owe much to the pioneering conservationist Douglas Tomkins, founder of North Face clothing.

You can take Aysén's Carretera Austral (p17) to Lago General Carrera, and its marble caves, and down to little Caleta Tortel perched beside Baker Fjord between the Northern and Southern ice fields. See p39.



# THE FIORDS OF ANCUD AND BEYOND

The Gulf of Ancud separates Chiloé from the mainland and leads into channels behind the Chonos and Guayaneco archipelagos. Eventually it reaches the astonishing Glacier San Rafael. You can explore this rugged wilderness from the comfort of an expedition cruise ship, see p49.

Make it happen	page
North to South	29
Andean Circle	33
Chile Odyssey (small group journey)	37
On the Road in the Lake District and Patagonia's Far South	38
Driving the Carretera Austral	39
Multi-Active Chilean Lakes & Patagonia	40
Life in Chile	45
Birds of the Centre and the South	46
Birds of Chile	47
Lakes and Fjords	49



# **Bernardo O'Higgins**

A colossus of the South American independence movement, 'Don Bernardo' is first among those credited with Chilean nationhood. Chile's largest national park. which begins in Aysén and crosses into the far south, hears his name

Bernardo's father was an Irishman from Sligo who was a junior officer in the Spanish colonial military when Bernardo was born in 1778, but who catapulted to prominence to become governor of Chile and Vicerov of Peru by the time his illegitimate son was twenty The two never met. Bernardo was sent to London for his education, where he quickly became involved in the nascent Latin American independence movement, inspired by the Venezuelan Francisco de Miranda He moved to Spain then returned to Chile when his father died, leaving him enough land to become a very wealthy gentleman farmer

When Spain fell to Napoleon its colonial elites began to rebel—some as royalists, some as nationalists. The Chilean elite was largely royalist, and although O'Higgins was a nationalist he was elected to the congress, and gained a military role when Spain sent troops to wrest back control. He won a small battle and rose to colonel under General Carrera. When the Spanish had been ejected and the fight turned inwards between royalists and nationalists, O'Higgins guickly turned into an inspirational leader for the unsuccessful, factionalised, nationalists.

In exile O'Higgins and Carrera allied with the Argentine San Martin, and returned to Chile to overthrow the royalists in a series of battles. A long-running feud with Carrera ended with the latter's demise O'Higgins' real success now began. He governed Chile for 6 years, setting up the most important civil structures: courts, colleges, hospitals. He then instituted

> This last was too much for Chile's ever-powerful landowners and O'Higgins was deposed into exile, briefly joining Simon Bolivar in the liberation of Peru before retiring to private life in Lima. He died there

Chile ★ GUIDE: LAKES AND FJORDS

# Where to stay in the Lake District, Chiloé and Aysén

Our HOTEL GRADES are explained on p55

There are plenty of options at all levels in the Lake District, many in timber, some styled on Swiss chalets, some more exotically imagined. On Chiloé Island there is a scattering of stylish contemporary lodges and some characterful family-run small hotels. Venturing south into Aysén and for the Carretera Austral the breadth of choice rapidly evaporates, but there are enough workable places to stay for an enjoyable trip.





AWA Hotel is an architecturally impressive property on the shores of Lake Llanguihue. It is built in bare concrete with large windows for stunning lake and volcano views from all areas of the hotel. Guest rooms have walls of timber and exposed brick, wooden floors, local textiles and handicrafts, and full height windows. The restaurant specialises in local cuisine, with some ingredients grown in the hotel's organic garden. There is a spa and swimming pool. The hotel offers an extensive selection of local excursions.



Casa Kalfu MID-RANGE

Casa Kalfu ('kalfu' means 'blue' in the Mapudungun language of the Mapuche), is a characterful hotel in Puerto Varas. The hotel has 19 comfortable rooms, 6 with views of Lake Llanguihue and the Osorno Volcano. All are nicely decorated with local handicrafts and wooden furniture made with reused timber from native trees. The friendly hotel is run by English-speaking owners who are knowledgeable about the local area. There is a small lounge and bar area.



Cabana del Lago MID-PLUS

Five blocks from the centre of Puerto Varas this is a large hotel with 157 rooms, but family-run and with a friendly attentive atmosphere. The hotel stands just above the shore of Lake Llanguihue. All rooms (standard, superior and suite) are comfortable and pleasantly decorated with a homely feel and have either park or lake views. There is a spa with heated swimming pool, an indoor restaurant with large panoramic windows, an outdoor terrace for alfresco dining and a bar.



Casa Molino **UPPER RANGE** Puerto Varas

Casa Molino is an intimate 11 room hotel with charm and a home-fromhome feeling. Set beside the shore of Lake Llanguihue, it has impressive views of Osorno, Calbuco and Tronador volcanoes

Rooms are clean, spacious and nicely decorated and the hotel features a dining room, lounge and a lovely garden terrace where guests can enjoy the really spectacular views across the lawn to the lake. The hotel is on the outskirts of Puerto Varas, which is a short drive away.



Palafito 1326 MID-RANGE

Palafito 1326 is a very sweet boutique B&B in a traditional stilted Chilote building on the seafront of Castro, Chiloé's capital.

Rooms either have town or bay views. All are decorated with native woods, local textiles and feature large windows. Guests can enjoy the communal dining area with views across the bay, as well as a roof terrace area with views along the coastline. Only simple snacks are served.



**Hotel Parque Quilquico** 

Hotel Parque Quilquico is a small 21 room modern hotel drawing on authentic Chiloé themes and using local wood and textiles. 13 of the rooms are in the main building and 8 rooms are in traditional stilted villas. All have a large window and balcony. The villas have two bedrooms and a living room area and are a good choice for families. The hotel has a strong green ethos, and is big on recycling. It offers some spa facilities, a swimming pool and restaurant specialising in seafood.



Puyuhuapi Lodge & Spa UPPER RANGE Aysén Region, near Queulat NP

Puyuhuapi Lodge has an amazing, isolated setting on the edge of Dorita Bay in the midst of lush forests. Rooms are decorated in local style and feature private balconies for views of the spectacular location. The hotel places strong emphasis on its isolation and encourages guests to immerse themselves in nature: there are no TVs and wifi is limited. Guests stay on an all-inclusive basis including excursions such as sea-kayaking, trekking, thermal waters and thalassotherapy. Balmaceda is the nearest airport: 4h by road, then 10min by boat to arrive at the lodge.



El Mirador del Guadal

El Mirador de Guadal is reached by the Carretera Austral and stands on the southern shore of the General Carrera Lake with views over the water and glaciers of the southern ice field. This small hotel has 9 cabin style rooms with a small living area, private terrace and access to the lakeside. Each cabin is named after a regional plant or animal. The larger suites can accommodate up to four people, and are located by the edge of the lake. The hotel's restaurant serves Chilean and international dishes using many ingredients from the lodge's garden.

# **Expedition lodges**

# Tierra Chiloe

See 'Expedition Lodge Collections' feature on p42-43.

N	
ı.	Worth a mention
И	Hacienda Hotel Vira Vira Pucón
Ų.	Top range lodge set in 55 acres of native forest offering a ra
	excursions from hiking and horse riding to helicopter rides.

Hotel Antumalal Pucón Soutique hotel just outside Pucón on the shore of Lake Villarrica. Hotel Malalhue Pucón

Mountain style hotel with 24 pleasant guest rooms, restaurant, bar and outdoor heated swimming pool.

Ocio Territorial Hotel Chiloé **UPPER RANGE** Restored old house on the Rilán Peninsula recently renovated in a

traditional style using local materials and native wood. Mari Mari Resort and Spa Punta Puga TOP RANGE

Gorgeous new coastal retreat in a private reserve 2h west of Puerto Montt. Hacienda Tres Lagos Puerto Guadal By the Carretera Austral with views of the Negro Lake this hotel offers

19

comfortable, cosy rooms in rural surroundings



Chile ★ GUIDE: THE FAR SOUTH



atagonia comes to a crescendo in the south, where the dry empty steppe in Argentina runs into Chile's complex of peaks, glaciers, lakes, fjords and ice fields. Here the Andes have lost none of their power to impress, but they are much, much lower.

# **TORRES DEL PAINE**

The huge Southern Patagonian Ice Field, held aloft between Andean sierras, stretches south losing height as the mountains descend into lower and lower stages to reach Chile's extreme tip. But geology holds a final surprise: a collection of great peaks thrown up from deep inside the earth, daunting pinnacles and spires of granite, defiant and forbidding, an icon of Patagonia—the Towers of Paine.

The *Torres del Paine* massif gives its name to Chile's most spectacular national park and UNESCO Biosphere Reserve. The park and the areas around it are a stunning destination that draws adventurers from around the world.

The massif is a complex collection of peaks. The towers stand majestically in their own group to the east. An equally striking pair of peaks, the 'horns' of Paine, rise over a long lake to the south, between the hulking Paine Grande and Mt Almirante Nieto. The Grey Glacier pushes down from the ice field on the west of the massif, spilling icebergs into Lake Grey. Beyond, peaks furl off the remaining Andean sierras as they stream south. If you feel the need to climb them all you should put aside a lifetime.

Torres del Paine is hallowed ground for walkers with less time than that. There are beautiful day walks all around the lower levels of the park. In the pure clean air you stretch your legs with stunning views of lakes, glaciers and peaks

following trails that lead across low hills and valleys, through beech woods alive with birds and meadows grazed by guanacos. With more determination you can take challenging hikes into the massif itself, ascending to the base of the Towers, into valleys that penetrate deep into the centre, or skirting the mountains to glacier lookouts. See p40-41.

You needn't exert yourself at all. You could drive through the park stopping at viewpoints, or take the boat that sails up the long lake to the very snout of the Grey Glacier. Or simply relax in a spa at one of the top expedition lodges that serve the park.

These lodges offer the ultimate experience. Their architecture is stunning. Their rooms, food, and facilities are all first rate. They send you out into the park with the best guides on daily expeditions of your choice, leaving the spa to others until the evening. You emerge renewed: rested, nourished and exercised. See p42-43.

Wildlife is, of course, superb. Pumas are the highlight, and are reliably seen in the right seasons with suitable effort. You will certainly see elegant groups of guanacos dotted around the hillsides, deer, flightless rheas (South America's answer to the ostrich), eagles and condor soaring above, and black-necked swans and a host of other waterbirds on the lakes. See p44, 46 and 47.

The park holds plenty of treats for geologists. A small example is thrombolites: extraordinary boulders of light limestone around the shores of some of its lakes. Produced by cyanobacteria they are now extremely rare, but once these bacteria created the first oxygen on Earth, for which we are all grateful.

Not quite so far back, around 10,000 years



# **Before the Europeans**

The far south of Patagonia has a long human history. The southern fjords of Aysén down to Tierra del Fuego is the land of the **Kaweskar**, a seafaring people who sailed in 9m canoes that held the whole family. 3,000 identify as Kaweskar today despite much resettlement The fjords of western Tierra del Fuego and the southern islands to Cape Horn are the land of their neighbours, the **Yaghan**—the world's most southern people—whose history spans 10,000 years. Traditionally nomadic, they hunted sealions, dove for mussels, and fished from large canoes. Against the cold, they used little clothing but put lots of grease on their skin and lit open fires—even in their canoes. Not an easy life. The **Selk'nam** people, whose lands cover the steppe areas of Tierra del Fuego, had little contact with European settlers and retained their culture until the late 19th century, when they were hard hit by gold rush incomers. The few hundred that remained in 1918 were photographed by Martin Gusinde, an Austrian priest and ethnologist, who made a vivid account of their Hain initiation ceremony (see photo above): look for the museum in his name in Puerto Williams.

PHOTOS ;
Los Cuernos, ;
rres del Paine ;
2 Wulaia Bay, ;
Tierra del ;
Fuego ;



Ushuaia, which is on the Argentine side of

the line, is the starting point for most cruises

to Antarctica. The ships sail out on the Beagle

Darwin saw his first glacier and 'Jeremy Button'

Gold was discovered in 1884. Enthusiastic

fevered gold rush as more finds were made and a

thousand miners arrived. Punta Arenas did nicely

at the time, but the sources were soon exhausted

fjords below dramatic mountainsides and rows

powerful beauty that began in the Aysén (p18)

Fuego. Separated from the placid Isla Grande by

a narrow isthmus, the Darwin range of low icy

volcanoes-the last gasp of the Andes-spills its

glaciers into the Beagle Channel. The last of the

maze of islands beyond it to the south is the Cape

This extraordinary world can be visited during

Horn archipelago, the stuff of mariners' legends.

the Fuegian summer by expedition cruise ship,

see p48: short cruises that complete a visit to

Atacama, Patagonia, Easter Island & Uyuni Salt flats

On the Road in the Lake District and Patagonia's Far South

Patagonia.

Make it happen

Patagonia Explorer

Chile Odyssey (small group journey)

Day Walks in Southern Patagonia

Birds of the Centre and the South

Chilean Expedition Lodges

Wildlife of the Far South

Multi-Active Chilean Lakes & Patagonia

North to South

The 'W' Trek

Lakes and Fjords

continues all the way into western Tierra del

of glaciers that descend from the Andes' ice

fields and high peaks. This world of rugged

coverage in the Buenos Aires press led to a

a young Fuegian taken to London in the Beagle's

Channel, where in 1833 the young Charles

first voyage was returned to his family.

and Isla Grande returned to a quiet life.

ago, the park was popular with giant sloths, or mylodons. Some lived in a particularly large cavern that you pass on your way to the west of the park, now open to visitors as the Cueva de Milodon, where their fossils were found, and even pieces of skin.

# **PUNTA ARENAS**

The small port of Punta Arenas looks across the widest part of the Strait of Magellan to the shores of Tierra del Fuego.

The town has an air of breezy remoteness, an outpost at the end of Chile. It was founded to safeguard Chile's claim to its southern territory, grew with the boom in sheep farming, served for a while as a nest of spies keeping track of passing shipping, and now enjoys a comfortable time with a bit of this and that.

There are mansions built by sheep barons, an artful cemetery, a naval museum, and the wood-panelled bar which welcomed Ernest Shackleton to the town in the period after the wreck of the Endurance. A few doors away stands Castillo Milward, the gothic fantasy where Bruce Chatwin's great uncle (the discoverer of the Milodon) had Shackleton to stay while he arranged the second and third attempts to rescue his ice-bound crew.

Punta Arenas has the best air connections to Santiago, and is the jumping off point for most trips to Torres del Paine, Tierra del Fuego, and expedition cruises into Chile's southern fjords and Cape Horn.

# TIERRA DEL FUEGO

Across the water from Punta Arenas lies Patagonia's final twist: the 'Land of Fire'-a romantic name some attribute to a Spanish king who thought 'Land of Smoke' seemed dull, and others say was inspired by the sight of fires aboard native canoes.

The main part of Tierra del Fuego, Isla Grande, is mostly steppe. A straight line separates Chile from Argentina. Sheep are reared on isolated ranches down to its southern coast at Estancia Harberton, the last ranch in the world, along the coast from Ushuaia, the last city in the world.







# Patagonia's dramatic western coast is a labyrinth of wild islands, sheltered channels and awesome

In September 1519, at the age of 40, with a turbulent

Sailing from east to west, all routes lead through to the Pacific. In the other direction the opposite is true. a maze of channels, flords, bays and inlets were all cul-de-sacs to frustrate explorers in the years after Magellan. Their charts express their frustration: Useless Bay, Paso Tortuoso, Last Hope Sound. In Magellan's day these were not just new lands far away this was true peril—the edge of Antichthon, the

upside-down world where the sun shines black-the nest of hell, where Dante's Ulysses saw Purgatory as the waves closed over his ship. No wonder Magellan kept to the opposite shore.

The Strait of Magellan, that key link in the history of exploration is today crossed at its narrowest point by small car ferries in 20 minutes. Stand on deck among the truck drivers and listen for the echoes of Magellan's men in the swirling wind and the cries of Ulysses on his



03 Puma, Torres del Paine

# Magellan

career of sea battles, exploration and controversy already behind him. Ferdinand Magellan set sail from the harbour below Seville with 5 ships, 237 men, and a mission to succeed where Columbus had failed: to find a westerly route to the Spice Islands. Magellan went south, exploring the Atlantic coast of South America as others had done, then sailed further until his fleet (now reduced to 4 ships) edged into an inlet whose briny waters signalled the hoped-for link to an ocean beyond. He sent 2 ships to explore the channel, one of which took fright and turned tail for Europe. With his remaining ships Magellan sailed into the strait that now bears his name and then passed easily through to the Pacific, where he turned right and went on to 'discover' the Marianas, Guam and the Philippines—where Magellan was killed in a foolish skirmish in 1521. His ships sailed on, finally returning to their original harbour reduced to one ship and 18 men, having achieved the first circumnavigation of

# Where to stay in the Far South

Torres del Paine leads the way with stunning contemporary architecture in stunning settings, headed by the three expedition lodges created by Explora, Tierra and Awasi (see p42-43), and some inspiring eco-builds. Lodges further afield, including those near Puerto Natales, have access to other good sites in the region with easy access into the park itself. Hotels in Punta Arenas are generally conventional in style.





Part award winning luxury hotel, part museum, the Singular is a stylishly adapted former cold-storage plant on the shores of Señoret Channel just outside Puerto Natales. Original factory machinery has been preserved to showcase some of Patagonia's human history, whilst the location takes advantage of spectacular views across the Last Hope Sound. Spacious and modern rooms have large picture windows facing across the water. Guests can stay on an all-inclusive expedition lodge basis with a choice of up to 20 excursions into the Torres del Paine NP or the Puerto Bories area.



# Torres del Paine

Hotel Las Torres is one of the few hotels actually inside the boundary of Torres del Paine National Park, making it a popular place to stay. All rooms are warm and cosy but suites and superior rooms have larger windows and better views. The hotel has a spa, bar and restaurant specialising in Patagonian dishes. There are stables on site for guests to go on a horse riding trip in this memorable location. Guests may stay on a bed and breakfast basis or an all-inclusive expedition lodge basis with a menu of active and other excursions available to them.



**Hosteria Pehoe** MID-RANGE

Hostería Pehoé was one of the first lodges in Torres del Paine, and has one of its most iconic locations on an island accessed by a long wooden footbridge. Its 40 simply-furnished cabin rooms are inward facing, but the hosteria's restaurant and cafeteria look out across Lake Pehoé to the Cuernos del Paine. The standard of lodging here is more basic than other options in and around the park, but the location gives good access to the centre of the park and the view is amazing.



**UPPER RANGE** Remota

An architecturally impressive building, designed with its Patagonian surroundings in mind, featuring large floor to ceiling windows in a panoramic effect so that guests can feel Patagonia throughout the hotel. The 72 rooms are spacious and decorated with wooden features and regional textiles. There are plenty of large, bright communal areas to relax as well as a swimming pool and spa. Guests can stay on a bed and breakfast or all-inclusive expedition lodge basis with walks and other



Patagonia Camp **UPPER RANGI** 

### Torres del Paine

On the forested shore of Lake Toro with distant views of the Paine massif, and just 15km from the entrance to Torres del Paine National Park Patagonia Camp's 18 luxury yurts offer glamping style accommodation. The yurts have en-suite bathrooms, normal windows plus a roof window to enjoy the stars, and private terraces. They are well-heated. In the main hotel building there is a lounge, bar and restaurant. Guests stay on a bed and breakfast or all-inclusive expedition lodge basis with a menu of excursions in and around the national park and surrounding forest.



This no-frills lodge clad in lenga wood maintains a welcoming, rustic Patagonian style with a living room with fireplace, reading room, bar and restaurant. Guest rooms in two sizes have either a fjord or interior view, and all have central heating. The lodge is a 1.2km walk from Puerto Natales beside a coastal road where you can see black-necked swans,



**Hotel Lago Grey** 

# Torres del Paine

On the shores of the Lago Grey lake with impressive views across the water. Hotel Lago Grey is in the western sector of the park, a good location for a number of walks, as well as the boat rides up to the snout of the Grey Glacier itself. The lodge consists of 60 rooms (standard and superior) in low blocks connected by open wooden walkways. The superior rooms in particular are well designed for the spectacular views, with full height windows framing the lake with the Paine massif behind.



**EcoCamp Patagonia** UPPER RANG

Within sight of the Torres peaks, EcoCamp specialises in comfortable sustainable accommodation. Among the first of its kind, its ethos is inspired by the Kaweskar'leave no trace' lifestyle. Its geodesic domes run almost entirely on solar and hydraulic energy. There are three levels of room, from basic standard domes with shared outdoor bathrooms, to the full glamping experience in the suites which have state of the art composting toilets in fully equipped bathrooms, and low-emission stoves to warm the rooms at night.

# **Expedition lodges**

# Explora Patagonia Tierra Patagonia Awasi Patagonia

See 'Expedition Lodge Collections' feature on p42-43.

# Worth a mention

	HOTEI Cabo de Hornos Punta Arenas	UPPER RANGE
	Central with modern rooms, views to city or Strait of	Magellan.
	Isla Rey Jorge Punta Arenas	MID-RANGE
GE	Renovated old house by the main plaza, 22 well equ	ipped rooms.
	Rio Serrano Torres del Paine	MID-PLUS
	Beside Torres del Paine NP by the Serrano River. 95 ro	oms, B&B or Al.

Pampa Lodge Torres del Paine Small, hip hotel beside Torres del Paine NP by the Serrano River, large windows to spectacular surroundings

Simple Patagonia Puerto Natales MID-RANGE Hip hotel echoing traditional Chilean farmstead styles with panoramic windows giving open views of Last Hope Sound and beyond

23

Lakutaia Lodge Puerto Williams **UPPER RANGE** Tierra del Fuego looking to the Beagle Channel, with excursions.





aster Island is one of the wonders of the world. Just 14 miles across, it is one of the planet's most isolated fragments of land the tip of a huge volcano rising from the deep sea bed in the emptiness of the Pacific Ocean.

Properly called Rapa Nui (while its people are Rapanui) it was first settled from Polynesia 2,000 miles away, probably by chance and perhaps only once. There is little agreement as to exactly when.

The pioneers flourished on an island that they found with lush palm forests and the largest bird colony in the Pacific. In their isolation they developed an extraordinary culture which is still surrounded by mystery and conjecture.

Their god, accompanied by birdman deities, gave the leaders the power to safeguard and nurture their people. Some believe that the island's gigantic stone figures were erected to remember the leaders and preserve the power they helped to bring down from on high.

These great *moai* statues are among the most recognised images in the world-a symbol of all that is remote, exotic and still mysterious. They inspire the world to travel, to explore, and to witness at first hand the things that have made us human in our different ways.

The statues are dotted around the island, many on special platforms within the outlines of ceremonial plazas. They are often in truly stunning locations.

Rapa Nui is shaped in a tilted triangle with a large volcano in the north and two smaller ones at east and west. The whole island is a national park and UNESCO World Heritage Site.

Polynesian influences are echoed in the island's

open and welcoming culture spiced with an independent spirit. About half its 5,000 residents identify as Rapanui, and the Rapanui language is spoken around the island alongside Spanish. 95% of islanders live in or around the little town of Hanga Roa on the west of the island.

Hanga Roa is a very agreeable place that dawdles along a wide rocky bay, with small beaches, a wharf for fishermen and other necessities. It has the only mains electricity and running water on the island, both its banks, the only hospital, and practically all its shops and restaurants. A small airport for flights from the Chilean mainland separates the town from the slopes of Rano Kau volcano.

There is a good choice of accommodation, with some very fine options at the top end of the scale. Getting around the southern part of the island is reasonably easy on its small roads, while much of the north is accessible only on foot or horse.

Rapa Nui's rocky coastline also has some pinktinged sandy beaches for relaxing and clear waters for snorkelling and scuba diving. The island is especially good for walking. Frequent clear skies give good opportunities for star-gazing.

The Tapati festival, usually in February, coincides with the peak season of visitors to the Island. The festival fortnight crowns a Tapati Queen and there are numerous jolly competitions from dancing to canoeing.

Make it happen

Atacama, Patagonia, Easter Island and Uyuni Salt Flats

Lost in the middle of the Pacific the island's community was inspired by the sea birds that came and went freely across the ocean. Their creator god, Makemake, is shown in rock carvings alongside Birdman deities with the round eyes and hooked beak of a frigatebird. The sea birds on whom the frigatebird prevs were important to the islanders. Terns and boobies flew in to nest on the small islets below the stunning cliff-edge crater of Rano Kau volcano, laying eggs that brought the islanders a sudden feast of food. Fetching the eggs from the islets developed into a ritual, with each village sending its leader to a eremonial site at Orongo on the top of Rano Kau, Each leader sponsored a competitor in a contest to be first to bring an egg from the bird colonies out at sea up to the

The winning leader became sacred. He was kept in seclusion for a year, fed by attendants and not allowed to cut his hair or fingernails. He mediated with Makemake in some way, perhaps to bring support and rotection to Rapa Nui and his village. t is suggested that Rapa Nui's iconic statues, or moan night reflect this. They are placed on special platforms or abus, around the island. The statues seem to celebrate the leaders' seclusion with topknots of stone for their uncut hair, and long fingernails. These great statues, weighing up to 80 tonnes, were mostly carved in soft volcanic 'tuff' rock (though the moai in the British Museum is unusually of basalt) at a single guarry and transported by a well-coordinated eam effort, perhaps by walking them upright. The final puzzle of the many that swirl around Rapa Nui s why most *moai* came to be placed face down on the ground. This seems to have coincided with the arrival of the first Europeans though it happened over a long period. The moai were respectfully lowered, rather than

oppled, and you will hear many intriguing theories on

# Sites around Easter island

Within the town the Museo Antropo P. Sebastian Englert offers a good

introduction to the island's history, geography and cultural origins, especially the significance of the *moai*, their rise and fall, and the Birdman cult. There are 3 ahu platforms at nearby **Tahai**, a favourite spot for watching sunsets.

Birdman symbolism is evident in the cave paintings of **Ana Kai Tangata** which lies below Orongo, the starting point of the Birdman race. The cave is reachable walking from Hanga Roa but access is tricky and it is best seen with

The volcano of **Rano Kau** is topped by a very large low crater which has a narrow rim on all but the western side where it has dropped away to give a fabulous view out over the Pacific. From a look-out point you can ponder that to the west the nearest inhabited land is tiny Pitcairn Island 2200km away, while behind you to the east it's Chile at 3700km. Walk around the crater's rim and you reach **Orongo**, key to the Birdman ritual (see p25). Down in the crater, an array of lakes and ponds support floating reeds of the species found on Lake Titicaca.

By the sea on Rano Kau's other flank is **Vinapu** where an *ahu* with 6 prostrate *moai* has large blocks of basalt so closely fitted that they seem to echo Incan stonework. This was interpreted by Thor Heverdahl, along with the reeds in the lake. as evidence for settlement from the mainland 5 more moai lie by another platform.

# **South coast**

Magnificent mogi line the southern shore of the island

Ahu Hanga Te'e, Ahu Akahanga and Ahu Vaihu are unrestored sites that show how the *moai* were left, face down in the earth, when they were taken down. There were 12 at Ahu Akahanga, which is where the first king reportedly retreated to live after a row with his

wife. Nearby are caves, petroglyphs and another ahu by the dramatic coastline. n contrast, the 15 colossal *moai* at **Ahu** 

**Tongariki** have been restored to their upright splendour—a 220m line of statues (some weighing up to 88 tonnes) that form the largest ceremonial platform on Rapa Nui, built with a certainty of style and an extravagance of effort that stretches belief. Restoration was carried out after the toppled *moai* were radically disturbed by a large tsunami in 1960. The mogis were mostly quarried from a hulking craggy mound of volcanic 'tuff' rock behind the coast at Rano Raraku where nearly 400 more lie iumbled in various stages of completion.

# North coast

The 370m cone of Poike volcano forms the corner between the south coast and the north coast. Poike is a seldom visited peninsula that drops into the ocean in steep cliffs and rugged capes. Going north, Ahu Te Pito Kura has the largest moai originally erected on a platform, and his name has come down to us. 'Paro' is a giant at 9.8m with a topknot adding another 2m. Sadly the stones that constituted Paro lie flat where they were toppled, but they were seen standing by a French explorer in 1838. A large round rock nearby is known as the 'navel of the world'. Legend says it was brought from Polynesia by the first king, but geologists beg to differ. Nearby, the little fishing community of Perousse, the only settlement outside Hanga Roa, faces the ocean behind a small hav beside Ahu Heki'i another mighty ahu platform. Two beautiful beaches, small and secluded at **Ovahe** and larger and more popular at **Anakena**, are both lapped by crystal clear water for swimming and snorkelling.

Anakena is said to be where the original

Polynesians landed and it was an important

site, with 7 moais restored upright, 4 with

settlement. It has the maiestic Ahu Nau Nau

topknots in place, rich carvings clearly visible and Ahu Ature Huki—with the first mogi to be raised again to its upright position, in a practical experiment by Thor Heyerdahl.

The star of the inland sites accessible by road is **Ahu Akivi** which bears 7 restored *moai* that look over the remains of a village and beyond to the sea, and is aligned with key star positions at the equinoxes. The *moai* are very similar to each other and make an especially good photo. Red rock for *moai* topknots around the island was guarried from **Puna Pau**, a small volcanic crater. Several lie around ready and waiting to be shipped out, with surface designs carved

A solitary *moai* at **Ahu Huri a Urenga** faces the dawn sun at the winter solstice, a date that marks various tapu, or prohibitions, that regulate fishing and other activities around the island. Someone made a mistake with his hands and another set had to be carved into him

## West coast

There are no good roads or tracks to the west coast, so its sites are much less visited. At Te Peu a lava tube cave was inhabited in earlier times, and beyond is an ahu set above sea cliffs next to the remains of an early village investigated by Heverdahl but with much more to discover. The country beyond is only accessible to walkers. but contains hidden gems, with further ahus at Maikati Te Moa and Vai Mata and a lovely bay at Hanga Oteo.

Care must be taken when visiting anywhere of such importance and vulnerability. This is reflected in the main park rules against touching the moai, petroglyphs or other archaeological artefacts, stepping on their platforms, or stepping off

# A Perfect Easter Island

This short but quite comprehensive visit to Rapa Nui takes in almost all the key archaeological sites at the right pace and with time to absorb what you see and experience. It can be easily extended for time to relax in this spell-binding location on the beach, by the pool, or walking and exploring

**Day 1** You are met at the airport (flights are from Santiago) and driven to your hotel in the Hanga Roa area. The rest of the day is free so that you can see the town and visit the **Museo** Antropologico P. Sebastian Englert and the Tahai moai, or

Day 2 BL Today you are collected to begin your exploration of this unique island. You first visit Ahu Vaihu and Ahu Akahanga on the south coast then continue to the main quarry at Rano Raraku. You visit **Ahu Tongariki** and continue to the north coast and **Ahu Te Pito Kura** and the 'navel of the world' stone, then spend some time relaxing at Anakena beach by Ahu Nau Nau and Ahu Ature Huki returning to your hotel at the end of the day.

Day 3 B You head to the Ana Kai Tangata cave close to Hanga Roa, followed by Vinapu with its fine stone work, then ascend Rano Kau to visit the ruins at Orongo related to the Birdman

In the afternoon you visit **Ahu Akivi** inland and continue to the **Puna Pau** quarry. Finally, you visit the dramatic **Ahu Huri a Urenga** standing alone at a site that marks the winter solstice.

Day 4 B A full day free. You might choose to relax at the beach, to walk inland, or take an extra excursion, perhaps on the west coast to Te Peu, or even the hike to Maikati Te Moa.

Surf lessons, glass-bottom boat trips, sailing trips, and specialist photography trips can all be found locally. The Kari Kari cultural centre offers dinner and a music display with traditional dress and

Day 5 B At leisure until it is time for you to be picked up for the airport to catch your return flight.

This is designed as an extension to a trip on mainland Chile, or after an Antarctic cruise. It is easily extended for additional days of walking or relaxing in paradise.







# Where to stay on Easter Island

Explora Rapa Nui Inland

TOP RANGE Stunning location, great architecture, high standards throughout. See 'Expedition Lodge Collections' feature on p42-43.

Hangaroa Eco Village & Spa Hanga Roa Fabulous seafront location. Curved lines and low grass-roofed domes

inspired by Rapa Nui landforms. 75 upmarket rooms with local arts have private terraces and sea views. Restaurant, bar, Excellent

Altiplanico Rapa Nui near Hanga Roa UPPER RANGE Upper range lodge with 11 spacious airy cabañas with double doors to private decks, set in gardens by the ocean. Good restaurant too.

La Perouse Rapa Nui Hanga Roa UPPER RANGE Delightful small hotel by the seafront in Hanga Roa. Just 3 suites and 1 bungalow. Garden terrace and bar look out to the ocean for great sunsets.

Taha Tai Hanga Roa Fabulous location looking out to the Pacific 5min walk from the centre of Hanga Roa. Practical rooms, restaurant, bar, nice gardens and an attractive swimming pool under the palm trees.

Puka Vai Hanga Roa MID-RANGE Close to the airport. Comfortable modern rooms decorated with local art around a patio and garden with swimming pool.

O'Tai Hanga Roa Good value practical option 5 minutes from the centre of Hanga Roa. 42 comfortable rooms, restaurant, bar and swimming pool





You could spend an entire sabbatical year in Chile without setting foot anywhere else on the continent. But if you like to cover a lot of ground on your holidays there are some very tempting ways to combine Chile with its neighbours.

# ■ Argentina

Chile has good flight connections with Argentina, a handful of border crossings by road, and the fabulous 'lake crossing' between the Argentine and Chilean Lake Districts. Patagonia spans both nations and there are several connections between the two in the far south, beyond the extreme physical barrier of the Andes. BA flies direct to Buenos Aires in Argentina as well as Santiago in Chile, so 'open-jaw' tickets are possible and good value. Three trips in this brochure spend time in both Chile and Argentina.

Coast to Coast across Chile and Argentina Andean Circle Traditions, Food and Wine

Contact our specialists for other possibilities and visit our website at:

www.geodyssey.co.uk/argentina

# ■ Bolivia

An emblematic way to travel into Bolivia is by road from San Pedro de Atacama, travelling through the Bolivian Desert to Uyuni salt flats. Flight connections are few, but include an infrequent service from Santiago to La Paz. Two trips in this brochure spend time in both Chile and Bolivia.

Atacama, Patagonia, Easter Island and Uyuni Chile Bolivia and Peru

Contact our specialists for other possibilities and visit our website at: www.geodyssey.co.uk/bolivia

# ■ Peru

BA flies direct to both Santiago and Lima, making an 'open-jaw' return both practical and good value. Far and away the best connection is the overland route from the Atacama through Bolivia, featured in our 'Chile, Bolivia and Peru' trip. We have an entire Peru brochure dedicated to all that Peru offers. You can order or download your copy online.

In this brochure for Chile there is just one trip which includes Peru:

# Chile Bolivia and Peru

Contact our specialists for other possibilities and visit our website at:

www.geodyssey.co.uk/peru

There are very good connections between Chile and Brazil, with direct flights to São Paolo which connects to everywhere in Brazil and to London direct. Sadly we had no space in this brochure to write about Pantanal wildlife, Amazon cruises, and gorgeous beaches. Contact our specialists to discuss the possibilities and visit our website at:

# www.geodyssey.co.uk/brazil

# ■ Antarctica

An Antarctic expedition cruise is a major decision. Our Antarctica specialists are ready to help you choose the ship and the voyage that will work best for you. We can suggest other things you might like to do in Chile or Argentina on either side of your cruise, and create an itinerary that works best for you.

Antarctica and the South Atlantic **Expedition ships** 

Contact our specialists to discuss the possibilities and visit our website at: www.geodyssey.co.uk/antarctica

# ■ Falkland Islands and South Georgia

There are flights to the Falklands from Chile and from RAF Brize Norton. You can easily spend a week touring the islands, and there are several suggestions on our website. South Georgia's incredible wildlife can only be reached by ship. Several Antarctic expedition ships visit the island.

Contact our specialists to discuss the possibilities and visit our website at:

www.geodysssey.co.uk/falklands



Chile ★ TAIL OR-MADE TRAVEL





13 DAYS / 12 NIGHTS Suggested design for a tailor-made holiday.

# North to South

Chile from top to bottom. A wonderful trip to experience the very best of Chile, neatly designed for excellent value. A full array of amazing highlights, with much that goes beyond them.

### Santiago

**Day 1** You are met on arrival at Santiago de Chile and transferred to your hotel where you stay for two nights.

Day 2 B This morning you are collected from your hotel for a tour of Chile's capital. With your guide you stroll to Santa Lucia Hill, where Pedro de Valdivia founded the city in 1541. You visit the main *Plaza de Armas* with City Hall, National Museum, Central Post Office and Cathedral and other notable buildings nearby.

### Atacama

Day 3 B This morning you are transferred to Santiago airport for your flight north to Calama. You are met on arrival at the airport and taken to San Pedro de Atacama where you stay for the next 3 nights to explore this spectacular area.

Day 4 B You begin to explore Atacama with a visit to the stone fortress of Pukará de Quitor—one of the most important archaeological sites of the area. You continue to Tulor, one of Atacama's first settlements.

In the afternoon you head to the village of Toconao which looks out across the wide salt flats. Toconao's Church of San Lucas has a distinctive bell tower, built in 1750 from cactus wood and adobe. A small handicraft market is popular for alpaca wool and crafts.

Descending to the Atacama Salt Flat, you cross to Chaxa Lagoon where flamingos quietly feed as you enjoy the sunset.

Day 5 B Today you travel high into the Andes reaching 4800m, the height of Mt Blanc—there are good alternatives at lower altitudes, close to the mighty Licancabur Volcano (5916m) and the border with Argentina.

You journey through a *puna* landscape of lagoons and meadows, and pastures where llamas have grazed for centuries, to the weirdly eroded *Los Monjes de la Pacana*, where wind and frost have sculpted standing rocks into the shape of monks—*monjes* in Spanish. The monks guard the *Salar de Aguas Calientes*. Look for flamingos, vicuñas, rheas, ibis and other wildlife of the altiplano here. You return to San Pedro in time for lunch.

In the latter part of the afternoon you leave your hotel again for the lunar setting of the Moon Valley—one of the Atacama's most iconic sites. You look across Death Valley with its impressive salt formations before enjoying the sunset at Kari viewpoint.

**Day 6** B A pre-dawn start for the drive to the Tatio Geysers (4320m) among the world's largest and most impressive geothermal fields, puffing and steaming in the early morning chill.

As you return you stop by the wetlands of Putana and at little Pueblo Machuca before arriving back in San Pedro.

You are transferred to Calama airport for your flight back to Santiago for one night.

# **Chilean Lake District**

Day 7 B Today you fly from Santiago to Puerto Montt in the Chilean Lake District.

You are met on arrival and taken for a tour of the city: the main *Plaza de Armas* with its unusual wooden cathedral built from native larch, Melipulli Hill for views down to the port and fishing boats in the Tenglo channel, and Angelmo Market where the day's catch is laid out for sale and Chilean specialities such as *curanto* and *paila marina* are on the menu in nearby restaurants.

It is a short drive north to Puerto Varas on the shore of Lake Llanquihue opposite snow-capped Osorno Volcano and the peaks of Calbuco Volcano and Mt Tronador. The town's Germanic architecture reflects its founders' origins, and you visit the hillside church with your guide who gives you an introductory tour around the town where you stay for the next 2 nights.

**Day 8** BL Start today's touring with a short visit to the beautiful Petrohué Falls that cascade down volcanic rock, before boarding a boat across the beautiful Lake Todos los Santos to Peulla, a remote village in stunning countryside for lunch.

The snow-capped Osorno and Tronador volcanoes are ahead of you as you sail back across the lake, on a service that forms part of the fabulous 'lake crossing' route through the Andes to Argentina. From the landing you return by road to Puerto Varas.

## The Far South

**Day 9** B You are driven to Puerto Montt to fly south to Punta Arenas where you are met and taken to Puerto Natales, your base for the next 3 nights. During the 3 hour drive across the grasslands of the Patagonian steppe keep an eye open for grazing guanacos and family or these

There is some free time for you to explore Puerto Natales for yourself and line up a restaurant for dinner.

Day 10 BL Today you are collected from your hotel and taken to the pier at nearby Puerto Bories for a cruise along Last Hope Sound.

This is a very scenic journey through Patagonian landscapes, which, if the Patagonian weather is being kind, gives long views of mountain sierras, waterfalls, and forests that give way to sheep farming estancias. Along the shore you should see black-necked swans and colonies of cormorants.

You reach a point below Balmaceda Glacier, which descends from the Southern Ice Field and calves small icebergs in startling blues into the Sound. At little Puerto Toro you disembark for a walk of about an hour through native *coigue* woods to reach a stunning viewpoint near the snout of Serrano Glacier, creaking and cracking in the remote silence.

Your boat continues to a small estancia where you stop for a traditional *asado al palo*, or 'lamb on the cross' roasted by an open

fire, with an opportunity to experience life on a sheep farm, and walk out or ride horses onto the lakeside steppe if you wish. You sail back to Puerto Natales and are transferred back to your hotel by the late afternoon.

### orres del Paine

Day 11 BL Leaving Puerto Natales early, you travel by road into the spectacular Torres del Paine NP, undoubtedly one of the most beautiful and impressive reserves in the world with its distinctive granite peaks, lakes and glaciers.

During the day you tour the main sites of the park, from the Cerro Castillo entry to the exit near the Milodon Cave, including many of the iconic views of the Paine massif, such as Lago Sarmiento and the Amarga Lagoon where on a sunny day the granite towers are mirrored in the clear water.

You visit the Salto Grande waterfall, you stop at Nordenskjöld Lake for views of the *cuernos*, or horns, and at Lago Grey where you can walk across a hanging bridge over the Rio Pingo and along the lake's shingle shore to an island forest of *lenga* trees and views of the floating Grey Glacier. Leaving the park you stop to walk inside

the Milodón's Cave beside a replica of the mylodon, a giant sloth from the Pleistocene era whose remains were found here.

You should reach your hotel in the early evening after a very full day.

# <u>Santiago</u>

Day 12 B Saying goodbye to the south you travel back to Punta Arenas to fly back to Santiago in central Chile for a final night.

Day 13 B A free morning to explore Santiago some more before you are collected and driven to the airport in time for your overnight flight back to the UK.

If you have more time, you could easily extend this trip, perhaps to visit Easter Island, or to spend a few days among the vineyards of the Central Valley and in Valparaíso.



GEODYSSEY | CHILE T: 020 7281 7788 www.geodyssey.co.uk/chile

Chile ★ TAIL OR-MADE TRAVEL Chile \* TAIL OR-MADE TRAVEL











20 DAYS / 19 NIGHTS

# Patagonia Explorer

Properly remote. Perfectly comfortable. Venture forth between two vibrant capital cities into remotest Patagonia, including a cruise in fjords and sheltered channels all the way to Cape Horn.

### Santiago

Day 1 You are met on arrival in Santiago and taken to your hotel. Your guide provides a short walking tour near your hotel by way of introduction and orientation. You then have the rest of the afternoon to relax at your hotel or to start to explore the city.

Day 2 B Free in Santiago for your own sightseeing. You might like to visit some of the city's museums and art galleries, or explore the main sights around the Plaza de Armas.

### Southern Patagonia

Day 3 BD You are collected from your hotel for your flight to Punta Arenas, where you are met and driven north to the iconic Torres del Paine NP for a 3 night stay, full board, at an expedition lodge.

There is a wide range of half day and full day activities on offer, so that you can choose what you would like to do day by day. Walking options range from strenuous all day hikes to more gentle trails on largely flat terrain

There are usually also wildlife-viewing activities around the park, and the option of boat trips or horse-riding.

# Torres del Paine

Day 4-5 BLD Two days of activities from your expedition lodge, chosen by you from each day's menu of options.

Day 6 BD You return by road to Punta Arenas in time to board your cruise on Stella Australis for their 'Fjords of Tierra del Fuego' voyage. Details of the voyage can be found our website. We can tailor your trip to fit other voyages.

Check-in is from 13:00-17:00 and you embark at around 6pm. With a welcome drink on board the cruise sails out across the Strait of Magellan as the lights of Punta Arenas fade into the distance

Day 7-9 BLD Three days cruising the fiords and glaciers of the Tierra del Fuego archipelago in sheltered waters.

The 'Fjords of Tierra del Fuego' voyage sails down the Strait of Magellan, explores the north of the archipelago and enters the Beagle Channel. It sails along 'Glacier Alley' past a succession of spectacular glaciers that flow from the Darwin Range to the Murray Channel, Nassau and Wulaia Bays, and thence to Cape Horn.

You pass dramatic mountain scenery and enter fjords where huge glaciers calve icebergs into the sea.

Each day you take expeditions off the ship in rugged small boats to approach close to the snouts of glaciers, or go ashore. There are optional walks to spectacular viewpoints or close to a glacier.

To reach Cape Horn, the voyage enters the astonishing Wulaia Bay, described by Darwin, where you go ashore to visit the museum (in an old radio station) which tells the story of the Yámana.

At Cape Horn you disembark to explore this windswept place at the end of the world, following the path to the Cape Horn monument. In severe weather seas in this area may be rougher and disembarkation may not be possible

world's southernmost city.

hotel for 2 nights. The rest of the day is free in Ushuaia.

# Tierra del Fuego NP

Day 11 B Depart for your half day tour into the Tierra del Fuego NP travelling through scenic coastal landscapes. You stop first at the Southern Fuegian railway station where you can choose to enter the Park on board the 'End of the World Train'.

places to see its flora and fauna. You may see Andean fox, beavers, rabbits and numerous bird species. You visit Enseñada Bay. Lake Roca and its beaver lodges, and Lapataia Bay at the end of

Return to Ushuaia with the remainder of the day free.

# Buenos Aires

Day 12 B You are collected and driven to the airport in time for your flight to Buenos Aires. You are met on arrival and taken to your hotel for a stay of two nights.

Day 13 B We have scheduled a free day today in Buenos Aires to enjoy this most European of South American cities, but if this will be your first visit to the city we could arrange a city tour to take in all the main sights during the day and an evening visit to a tango show, or a full day tour into the pampas to see a gaucho show at an estancia ranch

Day 14 B You are collected and driven to Buenos Aires' international airport for your flight back to the UK.

Among many possibilities to extend this trip you might choose to visit Iguazú Falls, or perhaps spend a few days in the wine region of



Day 10 B Today Stella Australis sails into Argentine waters at the end of your cruise and docks in the early morning in Ushuaia, the

On arrival in Ushuaia you are met at the dock and taken to your

The trip travels through varied scenery in the park and visits good Argentina's legendary Ruta 40: 3,063km from Buenos Aires.

# Atacama, Patagonia, Easter Island, and the Uyuni salt flats

A classic journey encompassing many iconic locations. The world's driest desert, Patagonia's dramatic mountains and glaciers, the mystical world of Easter Island, and the spell-binding landscapes of the Bolivian deserts and the salt flats of Uyuni. Designed

# Santiago and the Central Valley

Day 1 You are met on arrival at Santiago and transferred to your hotel where you stay for two nights.

Day 2 B A morning tour with a local guide to introduce you to Santiago and its main sights.

In the early afternoon you head into the Central Valley to one of Chile's notable wineries. You visit its vineyards and cellars, view the vinification process, and conclude with an elegant tasting session. You return to your Santiago hotel.

## The Far South and Torres del Paine

Day 3 B To the airport for your flight to Punta Arenas on the Strait of Magellan in the far south. You are met and driven to Puerto Natales, your base for the next 3 nights. On your 3 hour journey across the steppe keep an eye open for ñandu (greater rhea), caracara, guanacos, foxes and armadillos. Arriving by the shore of Last Hope Sound the rest of your day is free to explore.

Day 4 BL A local guide meets you at your hotel and brings you to the pier in nearby Puerto Bories for a cruise through Last Hope Sound to glaciers that descend from the Southern Ice Field to feed its northern extreme. This is a very scenic journey through Patagonian landscapes, which, if the Patagonian weather is being kind, gives long views of mountain sierras, waterfalls, and forests that give way to sheep farming estancias.

Along the shore you should see black-necked swans and colonies of cormorants. You reach a point below Balmaceda Glacier, which descends from the Southern Ice Field and calves small icebergs in startling blues into the Sound. At little Puerto Toro you disembark for a walk of about an hour through native coique woods to reach a stunning viewpoint near the snout of Serrano Glacier, creaking and cracking in the remote silence.

Your boat continues to a small estancia where you stop for a traditional asado al palo, or 'lamb on the cross' roasted by an open fire, with an opportunity to experience life on a sheep farm, walk out amongst nature in spectacular scenery, or ride horses onto the lakeside steppe. You sail back to Puerto Natales and are transferred back to your hotel by the late afternoon.

Day 5 BL Leaving Puerto Natales early, you travel by road into the spectacular Torres del Paine NP, undoubtedly one of the most beautiful and impressive reserves in the world with its distinctive granite peaks, lakes and glaciers.

During the day you tour the main sites of the park, from the Cerro Castillo entry to the exit near the Milodon Cave, including many of the iconic views of the Paine massif, such as Lago Sarmiento and the Amarga Lagoon where on a sunny day the granite towers are mirrored in the clear water.

You visit the Salto Grande waterfall, you stop at Lago Nordenskjöld for views over the lake of the *Cuernos del Paine*, the dramatic 'Horns of Paine' peaks, and at Lago Grey where you cross a hanging bridge

with flair and insight by our team of knowledgeable Chile specialists, whose expertise is at your service. over the Rio Pingo and walk along the lake's shingle shore to an

island forest of *lenga* trees with distant views of the floating Grey Glacier. Leaving the park you stop to walk inside the Milodón Cave beside a replica of the mylodon, a giant sloth from the Pleistocene era whose remains were found here. You should reach your hotel in the early evening after a very full day.

Day 6 B Return to Punta Arenas to catch your flight back to Santiago, where you are met and taken to an airport hotel ready for your early flight to Easter Island next morning.

### Easter Island

Day 7 B Flying out into the Pacific, you touch down at the speck of land that is Rapa Nui, or Easter Island. You are met, escorted to your hotel in or near Hanga Roa with the rest of the day free to explore. You might visit the museum and the *moai* statues nearby.

Day 8 B You are collected from your hotel for a tour of some of the island's most emblematic sites. See p26 for their details.

You visit Ana Kai Tangata cave with drawings of stylised birds related to the Birdman contest, and Vinapu with stonework that matches Incan walls in Peru, with a view of Rano Kau volcano. Reaching the crater rim, with views across its lagoons and out to the ocean, you visit the ceremonial site of Orongo, also related to the Birdman contest.

In the afternoon you continue to Ahu Akivi, with 7 stone *moais* facing the sea, which may represent the 7 explorers sent by King Hotu Matu'a before he arrived to colonise the island. At the Puna Pau quarry you see where the statues' red pukao hats were made, then arrive at Ahu Huri a Urenga, whose single *moai* stands alone to mark the winter solstice.

Day 9 B Your second day of touring the island's key sites. You visit the platforms and fallen *moai* at Ahu Vaihu and Ahu Akahanga on the south coast then the quarry at Rano Raraku volcano where most *moai* were sculpted. You reach Ahu Tongariki, a ceremonial platform with 15 *moai*, and Te Pito Kura which has the largest statue erected on an *ahu* platform, the Moai Paro: 10 metres high and weighing 85 tonnes. Nearby you find the stone sphere that represents the navel of the world.

End the day at Anakena beach whose beautiful setting is made unique by the row of *moai*, backs turned to the sea, at Ahu Nau Nau. Return to your hotel

Day 10 B A free day on Rapa Nui. We can arrange an extra walking tour or boat trip if you wish.

Day 11 B Fly back to Santiago for one night.

Day 12 B Early morning flight to the Atacama Desert, landing at Calama where you are met and driven to your lodge in San Pedro de Atacama for 2 nights.

In the mid/late afternoon you are taken to visit the Moon Valley, an intricate lunar landscape of rocky outcrops, ridges and screes, fragmented with clefts and canyons. You continue to Death Valley with its impressive salt formations, then to Kari viewpoint, one of the highest points of the Salt Mountain Range, in time to watch the sunset. Return to your lodge.

Day 13 B This morning you travel into the Cordillera Domeyko, the western range of the Andes above the Atacama Desert, for breathtaking views of volcanoes, mountains, desert and salt flats.

You pause to see the 'Yerbas Buenas' rock carvings and paintings made by the ancient Atacameño people, pass the shepherd village of Matancilla, and reach the Rainbow Valley with hillsides in bands of reds, greens, blues, and purples. You visit the little settlement of Rio Grande with its adobe houses before returning to San Pedro.

Leaving your lodge in the mid-afternoon you visit the village of Toconao, with a craft market and little plaza in front of the Church of San Lucas, which has a separate bell tower, built in 1750 of cactus wood and adobe

You continue down to the Atacama Salt Flat, one of the world's largest, where you should see flocks of flamingos at the Chaxa Lagoon. There is time for you to enjoy the sunset while their friends elegantly flap by before you return to your lodge.

# Bolivian deserts and Uyuni salt flats

Day 14 BLD This morning you are picked up from your hotel in San Pedro de Atacama and driven to the Bolivian border at Hito Cajónes far below the towering Volcano Licancabur (5916m). After border formalities you enter the other-worldliness of the Bolivian deserts: dramatically changing landscapes of puna desert, wind-eroded rock formations, salt lakes, coloured lagoons and hot springs.

You journey to the Green Lagoon, the 'Dali' desert, the *Sol de* Mañana geysers, and the eye-popping Laguna Colorada lake where Andean, Chilean, and the much rarer James flamingo are seen. There is a classic photo stop at the Arbol de Piedra or 'tree of rock'. You overnight at a hotel on the edge of the Siloli Desert.

Day 15 BL Today you tour across the Siloli Desert, beside more dramatic highland lagoons and close to Ollague Volcano, stopping for views and curiosities. Along the way you pass by tiny hamlets where the locals keep flocks of llamas and alpacas. You should see foxes, viscachas and vicuñas too.

Arriving close to Uyuni you visit the train graveyard—witnesses to Bolivia's mining heyday. 100 years later you can walk beside and, with care, even board historic engines and carriages preserved in the dry desert air.

You stay one night, either in the town of Uyuni or upgrade to a 'salt hotel' built with blocks of salt on the edge of the salt flats. Day 16 BLD The Uyuni Salt Flat is the largest on the planet, a wide

world of glittering white out to the horizon. With driver and guide

offer salt bagged for the table or carved into blocks for building. Then you drive off onto the salt flats themselves. For most of the year you can drive across them to small islands

you stop briefly at the little settlement of Colchani where locals

where you scramble among giant cacti for amazing views. A picnic lunch is usually served in the middle of the salt flats.

When the salt flats are flooded (which can happen in January and February and a few weeks either side), you stay to the edge but with potentially even better views with the sky mirrored in the glistening surface, then visit the train gravevard on this day

Coming off the salar you continue via San Cristobal with the oldest church of the Bolivian highlands, the Katar lagoon and the 'city of rocks' to your hotel at Villa Mar.

Day 17 B Today you complete a circle of the Bolivian deserts, through the Quetena bofedales wetlands and high altitude lagoons, across the salt plains of Chalviri, back to the Green Lagoon and the border into Chile. Stay tonight in San Pedro de Atacama.

Day 18 B Fly from Calama to Santiago where you are met and driven to Valparaíso on the Pacific coast for 2

comes to your hotel to take you on a morning's tour to introduce you to Valparaíso. Your afternoon is

Day 19 B A local guide

free for you to relax or explore the city vourself. A taxi to Pablo Neruda's 'La Sebastiana' would be one possible

Day 20 B At leisure in Valparaíso until you are collected for your flight onwards or back to the UK from Santiago airport on the road into the capital.



31











# Coast to Coast across Argentina and Chile

You experience so much on this wonderful journey across South America from Atlantic to Pacific. Argentine life from hip Buenos Aires to gaucho simplicity. Spectacular scenery at Iguazú Falls, Salta and the Atacama. Santiago's art and culture. The famed Central Valley for wine, and Valparaíso at the journey's end.

### Buenos Aires and the Atlantic

Day 1 You are met at the airport on the arrival of your overnight flight and driven to your chosen hotel. Dropping off your bags you are taken for a tour of this cosmopolitan city, by turns elegant and scruffy, ostentatious and humble, full of creative ideas and yearnings for the past.

You visit its main landmarks, such as the Plaza de Mayo and the Obelisk, and stroll along broad metropolitan avenues. On narrower streets you explore colourful San Telmo and La Boca, and the stylish Palermo with its beautiful parks and gardens, then the Parisian ambience of Recoleta, and the newly smartened dockland of Puerto Madero

You return to your hotel late in the afternoon for a 3 night stay.

Day 2 B You are collected from your hotel and travel by road to a traditional estancia in the Pampas, the cultural heartland of Argentina, for a day among the gauchos. For lunch you tuck into a traditional asado of meat expertly cooked on an open fire. There is an option for a short horse ride with a gaucho to accompany you.

Day 3 BD Today is free to explore the city for yourself. You might choose some of its museums and galleries, a walk in the Costanera Sur by the River Plate, or to stroll the streets, stopping at cafes, boutiques, antique shops and markets as the mood takes you.

Later you are collected from your hotel for a tango evening at a famous theatre. Dinner is followed by an unforgettable tango show, with first rate musicians, dancers and singers.

Day 4 B A morning free in the city before you fly north to Iguazú. Your guide introduces you to the small town in the jungle on the Argentine side of the falls, before arriving at your hotel for 3 nights.

Day 5 B The small 'Rainforest Ecological Train' winds through a national park stopping at paths that lead to different areas of the

You begin with the lower circuit with views of smaller but still impressive falls, and the upper circuit: a short trail in the forest above the first few waterfalls.

Taking a level walkway suspended over the river you reach a platform with stunning views of the spectacular Devil's Throat cascade. Be prepared to get wet!

Day 6 B You are collected from your hotel to see the Brazilian side of the falls. Passport stamped, you arrive at a modern visitor centre with interactive exhibits and facts about the falls, and head to the start of a pathway dotted with superb panoramic viewpoints culminating in a catwalk to the base of the Devil's Throat's sheer mass of thundering water.

You have plenty of time to explore, take photos and enjoy the views before returning to Argentina. Let us know if you would like to include a boat trip, at extra cost.

## Northwest Argentina

Day 7 B You are driven to the airport for a morning flight to Salta in Argentina's dry northwest. A guide is waiting for you at the airport to take you to your hotel and then sightseeing around the city. Salta was founded by the Spanish in 1582 and its colonial-era buildings are relatively well preserved. You visit its historic centre. the Cathedral, churches and convent.

Day 8 B Touring north from Salta you visit Purmamarca below a hill of 'Seven Colours' in rock layers of earthy ochres, maroons, greys, rust reds and bruised purples. Travelling on, you visit the pre-Inca Pukará fortress, then cross the Tropic of Capricorn to reach Huacalera and La Pollera del Cova, a second hill of coloured rock.

At Uquía a picturesque church has 17th century Cuzco School paintings with 'arguebusier' angels holding muskets not swords. You pause at the church at Humahuaca on the way to the cathedral of San Salvador de Jujuy before looping back to Salta on a road through subtropical woods.

Day 9 B Today you are driven southwest from Salta on mostly unpaved winding roads, at first along the green Calchaqui valley then between dry hillsides of huge candelabra cactus to the remote village of Cachi. Your afternoon is free to explore this photogenic hamlet of adobe houses and quiet lanes. There is a small museum in the main square.

Day 10 B After a quiet morning, you are driven down a very scenic section of Argentina's famous Ruta 40 (here a rough mountain road), passing country villages then down through breathtakingly dramatic arid mountain scenery to the wine-growing city of Cafayate to stay 1 night. You'll be able to revive yourself with a glass of the white *Torrontés* for which this area is renowned.

Day 11 B In the morning visit one or two of Cafayate's wineries. You loop back to Salta along the Lerma Valley with its historic towns to reach the Quebrada de las Conchas or Gorge of Shells with rocks exotically carved by wind and water into 'the Amphitheatre', 'the Devil's Throat', 'the Toad' and 'the Castles'. Overnight in Salta.

Day 12 B Today is your longest travel day, as you cross by express bus into Chile, around 10-11 hours with stops. It's a spectacular route from the green valleys of Salta, across the high altiplano, past gleaming salt flats, and down into Chile to San Pedro de Atacama where you are met at the little bus station and taken to your hotel.

Day 13 B A more restful day, exploring the area close to San Pedro with a visit to Pukará de Quitor, a 17th century stone fortress that was a defence against the arriving conquistadors. You visit wellpreserved structures at Tulor which were perhaps the area's first human settlements. You return to the village and visit the church. In the afternoon you drive out to the dramatic Moon Valley and Death Valley and end on a high lookout for a glorious sunset.

Day 14 BL This morning you visit a lagoon on the Atacama salt flats

where you should see flocks of flamingo. You drive up to 4300m to the fantastic scenery of the Meñiques and Miscanti altiplanic lagoons. You pause for lunch at a tiny desert settlement and continuing to Toconao where a bell tower of cactus wood built in 1750 adorns the little village square.

Day 15 B An early start as dawn approaches, driving up to the Tatio Geysers, steaming and spurting in the cold air and early morning light. On the way back you stop briefly in the wetlands of Putana and the village of Machuca reaching San Pedro around lunch time. Your afternoon is 'at leisure' after your early start. After dinner you are taken for star gazing under some of the clearest skies in the world at an observatory with the largest public telescope park in South America. Simply awesome.

Day 16 B You are driven down to Calama for your flight south to Santiago where your guide and driver take you to your central hotel, with a brief introduction to the city and the area around your hotel for restaurants and places you might visit.

Day 17 B Art and poetry in Santiago, visiting with your guide the Pre-Columbian Art Museum, National Museum of Fine Arts, and into Bellavista to 'La Chascona' the Santiago home of Pablo Nerudahis 'love letter to the sea'.

# Valparaíso and the Pacific

Day 18 B By road across the Central Valley you pass numerous vineyards and stop to visit a notable winery. Later in the afternoon you reach the colourful port of Valparaíso, hugely significant culturally and geographically to Chile, and hugely significant to you as the culmination of your journey across the continent.

Day 19 B This morning you are taken on a walking tour of the city, so that after lunch you are free to relax or explore by yourself: a fine choice would be Neruda's 'La Sebastiana' house.

Day 20 B You are free in Valparaíso until the time when you are collected for the drive to the airport outside Santiago for your 'open-jaw' flight back to the UK or on to your next destination.



Chile ★ TAILOR-MADE TRAVEL











19 DAYS / 18 NIGHTS Suggested design for a tailor-made holida

# **Andean Circle**

Twice across the Andes. The supreme icons of Argentine Patagonia: the staggering Perito Moreno glacier advancing from the Southern Ice Field, and the glorious scenery of Bariloche. Through the Andes (by boat!) to the Chilean lakes and Santiago. Back into Argentina to Mendoza's vibrant wine region.

### **Buenos Aires**

Day 1 You arrive in Buenos Aires, probably in the morning after an overnight flight. You are met and taken to your hotel for a 2 night stay with the rest of your day free to relax.

Day 2 B A morning tour of this cosmopolitan city. You visit some of its landmarks, such as the Plaza de Mayo and the Obelisk, and stroll along grand boulevards. On narrower streets you explore colourful San Telmo and La Boca, and the stylish Palermo with its beautiful parks and gardens, then the Parisian ambience of Recoleta, and the newly smartened dockland of Puerto Madero. The afternoon is free for you to discover the city by yourself.

# El Calafate and Perito Moreno Glacier

Day 3 B This morning you are collected from your hotel for your 3h flight to El Calafate in Patagonia, where you are transferred to your hotel for a 3 night stay. You have the rest of the day free to explore the town: perhaps a walk to the shores of Lake Argentina, or a visit to the 'Glaciarium' ice museum and a drink in its ice bar.

Day 4 B Today you visit the spectacular Perito Moreno glacier. reached by road across the bitter beauty of the Patagonian steppe. As you approach the end of Lake Argentina the landscape becomes lush with trees (Antarctic beech, sour cherry, Chilean fire tree), colours changing with the season. At the park entrance you catch a first glimpse of the glacier: a massive expanse of swirling fractured ice sloping 30km down from the Southern Patagonian Ice Field high in the Andes. Trails and bridges bring you directly in front of the 60m wall of ice at the glacier's foot, 5km wide. The glacier can reach the opposite shore, dividing the lake until destroyed by the pressure of water. Perito Moreno is growing and moving, creaking, crackling and exploding as great shards of ice plummet into Lake Argentina.

You board a tourist boat and sail the 'Brazo Rico' for a thrilling experience of the simple power of nature

Day 5 BL A day in the country. You are driven on the 'Camino de las Estancias' back road to a typical Patagonian estancia by Lake Argentina. You stride or stroll with a local guide in rolling landscapes with views across the lake to the Andes beyond, by forests of *lengas* and *nires*. You will almost certainly see the austral parakeet (the most southerly parrot), plus patagonian hare, woodpeckers, caracara and eagles. Let us know if you would enjoy a horse ride—a lovely option at modest extra cost. While you are out on the land a 'lamb on the cross' is roasting by an open fire ready for lunch in the estancia's *quincho*. The gauchos then show off their skills: riding, sheep herding, shearing or preparing and baling the wool. You return to your hotel in the mid/late afternoon.

# Bariloche and the Argentine Lake District

Day 6 B A morning free to explore Calafate then you are driven to the airport to fly to Bariloche on the shore of Lago Nahuel Huapi in the Argentine Lake District. Ringed by hills and forests, the

picturesque town has an Alpine feel. You are met and taken to your nights; your quide can give you a brief rundown on places to visit hotel either in the bustling centre or by the lakeside out of town.

Day 7 B A morning tour around Bariloche and into Nahuel Huapi NP. There are wonderful views along the lake shore with a sprinkling of old houses built by pioneer settlers and a yacht club. Scenery and nature take centre stage with crystal clear lakes below forested hillsides. Take the chair lift up Cerro Campanario for stunning panoramic views across lakes and mountains. You visit a small village of Swiss settlers, returning to Bariloche with an afternoon free to relax, shop, or explore in or around the town.

Day 8 B A glorious day around the lakes. You first follow the Limay River through Nahuel Huapi and Lanín parks, stopping at the elegant resort of Villa La Angostura before joining the 'Road of the Seven Lakes': Correntoso, Espejo, Villarino, Falkner, Hermoso, Machónico and Meliquina. A stunning route brings you to San Martín de los Andes on the shores of Lake Lácar. Your return could be via Paso Córdoba or along Ruta 40 via Junín and La Rinconada.

## Lake Crossing to Chile

Day 9 B A day of adventure. Catch the early transfer bus to the little dock at Puerto Pañuelo where your main luggage is checkedin for the trip and you board a catamaran cruiser across Lake Nahuel Huapi to Puerto Blest. Disembark and hop on the waiting bus for the short trip to Puerto Alegre to board a second boat across the vivid emerald waters of Lago Frías with a backdrop of towering

Crossing the border into Chile on a country road, you continue to Peulla. an eco-village set in stunning countryside, where you stop for lunch. Back on the bus you drive to board your third and final vessel for your cruise across Lake Todos los Santos. From the boat you have vistas across the lake to the snow-capped volcanoes of Osorno and Tronador. Disembark at Petrohué for a short stop where the beautiful Petrohué Falls cascades along volcanic rock, before continuing by bus to Puerto Varas where you stay for 3 nights. A lot of logistics, but an amazing day.

# Chilean Lake District

Day 10 B Exploring the Chilean lakes, you visit Frutillar, a pretty town beside Lake Llanquihue, with gardens, colourful houses, tea rooms and a large theatre and concert hall on the lake shore. Frutillar is a perfect example of the traditions of its German settlers, as explained in the town's colonial museum.

Day 11 B A free day to explore the scenic town of Puerto Varas in its lakeside setting. We can arrange extra trips for you: active hiking, biking, horse riding, or rafting, or touring south to explore Alerce Andino NP or the fascinating island of Chiloé.

## Santiago and Central Valley vineyards

Day 12 B After a leisurely start you are transferred to Puerto Montt for your flight to Santiago where you are driven to your hotel for 3

close to your hotel. You may have free time to explore the city.

Day 13 B This morning your guide collects you for a tour of Santiago. You start with a visit to Santa Lucia Hill, where the city was founded in 1541. Historic buildings around the Plaza de Armas include the Cathedral, City Hall, National Historical Museum, and Central Post Office. The rest of your day is free: you might visit some of Santiago's world-class museums and galleries, see p11.

Day 14 BL Today you visit the Maipo Valley, Chile's prime wine region. Stopping at two vineyards you learn about wine production, with wine tastings at either or both.

# Across the Andes to Mendoza in Argentina

Day 15 B This morning you begin your second crossing of the Andes, on scenic mountain roads on a public bus or by a short flight. You are met in Mendoza and taken to your hotel for 3 nights.

Day 16 B Mendoza is the capital of the province of the same name, below a sierra of snow-capped Andean peaks gleaming against bright blue skies with more than 800 vineyards. On the city's treelined avenues, locals gather at their favourite café for a morning espresso while students scurry to lectures. Your guide takes you to the Iglesia de San Francisco, Plaza de Independencia, and Plaza España—the prettiest of Mendoza's many flower-filled plazas.

You pass grand mansions, stroll in the park and the guiet neighbourhood of Challao. In the afternoon you visit two vineyards in either Luján de Cuyo or Maipú, both key areas in the 'Land of Malbec', for wine tours and tastings.

Day 17 B A free day in Mendoza. Optional excursions to other wineries are available locally, including by bicycle. We can arrange a trip (at extra cost) to explore key areas further afield, and would recommend the scenic Uco Valley whose higher altitude vineyards are among the foremost exponents of modern Argentine Malbec.

# **Buenos Aires**

Day 18 B Transfer to the airport to fly to Buenos Aires, where you are driven to your hotel for a final night in Argentina. We can book

**Day 19** B You are driven to the international airport for your overnight

the UK.



33



19 DAYS / 18 NIGHTS

# Deserts, Stars and Cultures

A thoughtful life-enhancing journey. Go off-grid in the desert cultures of the Atacama and the wildlife sanctuary of Lauca. Spend time with the Rapanui on Easter Island. Real life in remote places.

### Santiago

Day 1 Arrive in Santiago, with a short walk with your guide to get to know the neighbourhood near your hotel.

Day 2 B Your guide collects you for a trip to a winery in the nearby countryside. You explore vineyards, view the production, visit the cellars and conclude with a tasting before returning to your hotel.

### **Atacama**

**Day 3** B You are driven to the airport to fly to Calama where you are taken to your lodge in San Pedro de Atacama. You visit the stark Moon Valley and continue to Death Valley before a sunset at Kari viewpoint and return to your lodge in the early evening.

Day 4 B A full day in the Atacama, visiting Pukará de Quitor, Tulor, San Pedro's church and return to your lodge. Out again in midafternoon to Toconao and down to Atacama Salt Flat where you should see flocks of flamingos at Chaxa Lagoon.

Day 5 B Pick up is at a daunting 4am for your drive into the Andes to Tatio Geysers, one of the world's most important geothermal fields, at 4320m. It is a primordial sight, lit by the dawn sun and in the early morning chill, as bubbling, spurting fumaroles and geysers throw steam into the clear mountain air. Pause on the way back at Putana's wetlands, below Colorado Volcano. Back in San Pedro by early afternoon, you are free until evening when you visit SPACE (San Pedro de Atacama Celestial Explorations) under the clearest skies on Earth. Experts guide you through the heavens and the night's planets, star clouds, and galaxies, as you try each telescope in the largest public telescope park in South America.

## quique

Day 6 B You are taken to Calama bus station for your bus trip (6h) to Iquique. You are met and taken to your hotel for 2 nights at this cosmopolitan town between giant sand dunes and the Pacific.

# Humberstone and the Route of the Geoglyphs

**Day 7** B Stopping at a monument to saltpetre workers you continue to the ghost town of Humberstone, and to Pozo Almonte which supplied water to the saltpetre trains. Passing a huge forest of *prosopis tamarugo*, a flowering tree that needs no rain, you drive to Cerros Pintados where over 400 geoglyphs of humans, animals and geometric shapes are drawn on the desert hillsides.

## <u>Arica</u>

**Day 8** B Today you travel by public bus to Arica, a journey of over 300km along the Pacific coast. You are put on the bus and met off it and taken to your hotel in this city 18 km south of Peru for 2 nights.

## **Azapa**

**Day 9** B Arica lies between the fertile valleys of Azapa and Lluta, rich in archaeological treasures and local cultures. They were key agricultural areas for the Tiwanaku and the Incas, whose traces are

seen in numerous geoglyphs, petroglyphs and Incan *colca* grain silos. At San Miguel de Azapa you visit an archaeological museum with an excellent collection of pre-Columbian artefacts and the 'Chinchorro Mummies' from around 5000BC

# Lauca NP

Day 10 B Driving up to the altiplano you stop at the 12th century fort of Pukara de Copaquilla and historic Parinacota en route to Lauca NP, a UNESCO Biosphere Reserve, where Chungará Lake, one of the world's highest lakes at 4570m, is set beneath *apu* (sacred mountains) and *payachata* (twin volcanoes). Super wildlife includes alpacas, vicuñas, llamas, viscachas and a notable selection of birds. You stay 2 nights in Putre.

# Surire Salt Flat and Aymara villages

Day 11 B The Surire reserve protects salt flats and high altitude ecosystems south-east of Putre at 4200m. Flamingos nest here, and the rheas gave their Aymara name of *suri* to the area. You pass through the Vicuñas altiplano reserve and visit stone villages of Ancuta, Guallatire and Viluvio where Aymara communities maintain ancestral traditions.

Day 12 B From Putre you visit the Aymara villages of Chapiquiña, Belén, Tignamar and Pachama connected by ancient paths to the Inca's network, and return to Arica for the night.

## <u>Santiago</u>

Day 13 B Fly to Santiago to stay at an airport hotel.

## Easter Island

Day 14 B Fly to Easter Island, a 5 hour flight. You are met at the airport and taken to your hotel in Hanga Roa with the rest of the day free to explore the

town and sites around it.

Day 15-17 B Three days
exploring Easter Island,
as described for days 8-10
of 'Atacama, Patagonia,
Faster Island and Ilyuni'

# <u>Santiago</u>

on p30-31.

Day 18 B You may have time for an extra excursion before you fly to Santiago.

Day 19 B Fly back to the UK, onwards in South America, or take an extra day or two to relax and explore the Central Valley.







15 DAYS / 14 NIGHTS

# Heartlands & Atacama Slow travel with a warm Chilean welcome.

Slow travel with a warm Chilean welcom Much to explore. Much to experience.

# Santiago and the Colchagua Valley

**Day 1** Driven to Santiago from the airport, you drop your bags at your hotel and your private guide is at your service for half a day (tell us the city sights you'd like to see), returning you to your hotel to check in to your room for 2 nights. The rest of your day is free.

Day 2 B Free day for sightseeing in Santiago.

**Day 3** B Guided visit to the scenic Colchagua Valley, and a winery with themed attractions. Night at a hotel in the heart of the valley.

**Day 4** B Visit the winery-linked Colchagua Museum which presents a history of Chile, and return to Santiago for one night.

# La Serena and the Elqui Valley

Day 5 B Fly to La Serena and driven to Vicuña in the Elqui Valley.

**Day 6** BL Exploring the Elqui Valley you visit 'Capel Pisco' to see how pisco brandy is made, and Montegrande, the home of Gabriela Mistral the first woman to win the Nobel Prize for Literature. You end the day at La Serena, your base for 3 nights. On Saturdays the Cerro Tololo observatory can be visited if pre-booked—ask us.

Day 7 BL Visit an isolated pocket of the Valdivian forest found 1000 miles away in southern Chile which survives here on sea mist, Continue to Valle del Encanto and petroglyphs from 100-600 AD, stopping at Ovalle on your way back.

**Day 8** B Free day. From late November to early March we can arrange a boat trip for whales, Humboldt penguins, dolphins and sea otters.

# Atacama

**Day 9** B Fly via Santiago to Calama, drive to San Pedro de Atacama for 4 nights. After dinner visit the SPACE star-gazing centre.

**Day 10** BL A morning visit to the Rainbow Valley and petroglyphs. Visit Toconao in the afternoon and Atacama salt flats until sunset.

**Day 11** B Leave pre-dawn to Tatio Geysers and return to San Pedro. Later visit Moon and Death valleys, with sunset at Kari viewpoint.

**Day 12** B Take an active half-day chosen in advance: hiking in Guatin Canyon and Cactus Valley,

the Cornisas hike in Death Valley, or Laguna Cejar mountain biking.

## Valparaíso

UK flight.

Day 13 B A free morning then back to Calama, fly to Santiago, and by road to Valparaíso for 2 nights.

Day 14 B A morning guided walking tour of Valparaíso.
Afternoon free in Valparaíso.
Day 15 B Santiago airport for your



Chile ★ TAIL OR-MADE TRAVEL



15 DAYS / 14 NIGH IS Suggested design for a tailor-made holiday

# Traditions, Food and Wine

A beautifully balanced journey across the South American continent for travellers who appreciate the pleasures of life.

### **Estancia in the Argentine Pampas**

Day 1 LD On arrival in Buenos Aires you are met and taken into the pampas to a traditional estancia outside San Antonio de Areco to stay for two nights.

Day 2 BLD A day of relaxation or activities around the estancia and getting to know the gaucho way of life.

# **Buenos Aires**

Day 3 B During the morning you are collected from the estancia and driven into Buenos Aires for a stay of three nights. Your guide escorts you for a half day introductory tour of this cosmopolitan city. You visit some of its landmarks, such as Plaza de Mayo and the Obelisk, and stroll along broad metropolitan avenues. On narrower streets you explore colourful San Telmo and La Boca, and stylish Palermo with its beautiful parks and gardens, then Parisian Recoleta, and the newly smartened dockland of Puerto Madero. You will hear of events that swayed emotions, changed lives and became the themes of stories, songs and theatre.

Day 4-5 B Two days free in Buenos Aires, for museums and galleries, shops and cafes. There are guided tours we can suggest to suit your interests, restaurants we can recommend, and perhaps an evening tango show.

## Mendoza

Day 6 B A driver collects you for your flight to Mendoza, where you are met and taken to your lodge in Luján de Cuyo, an area long-recognised for fine wine, for three nights. The rest of the afternoon is free to relax or explore.

**Day 7** BL Visiting two wineries in Luján de Cuyo or nearby Maipú you will be struck by the efforts of settlers who created productive vineyards in dry desert, extending irrigation systems created by the indigenous *Huarpes* community. You see traditional wine production methods alongside the latest technology, and finish with tastings. Wineries usually visited include Vistandes, López, Viniterra, Cavas Don Arturo, Carmine Granata and Cavas de Weinert.

Day 8 B Travelling further afield, you visit two more wineries in the now famous Uco Valley, an area of great natural beauty at the foot of the snow-capped Andes. In recent years Uco has seen significant development by the most cutting-edge producers with vines cultivated at around 1000 metres.

# <u>Santiago</u>

Day 9  $\,\mathrm{B}$  In the morning you are transferred to the airport for a spectacular flight across the Andes to Chile. You are met on your arrival in Santiago and driven to your hotel for a stay of four nights

Day 10 BL Santiago has three very fine museums and galleries which you visit today: the Pre-Columbian Art Museum, National Museum of Fine Arts, and Contemporary Arts. From here you explore the bohemian Bellavista neighbourhood, with lots of

restaurants, boutiques and galleries. Here you visit Pablo Neruda's 'La Chascona', a house that embodies the poet's eccentric, sociable style. It is a love letter to the sea, where he was at his happiest.

## Maipo Valley

Day 11 BL The Maipo Valley is home to vineyards with international reputations, such as Viña Cousiño Macul and the now ubiquitous Viña Undurraga and Viña Concha y Toro. Passing through quiet countryside you stop at two vineyards for short tours with tastings and a typical lunch of the Maipo region. Return to your Santiago hotel in the late afternoon.

# Colchagua Valley

Day 12 BL To the southwest of Santiago to explore the Colchagua Valley. The winery of Santa Cruz offers a full spectrum: wine tour, museum of Chilean history, automobile museum, and even a cable car to a hilltop view. Other wineries offer more traditional options.

# Casablanca Valley and Valparaíso

Day 13 B Travel west to a vineyard in the Casablanca Valley and then to Valparaíso for a 2 night stay. You arrive in good time for a guided walk from Prat Pier, through Plaza Sotomayor to the El Peral funicular, one of fifteen that are a vital part of the city's life. At the top you step into the winding lanes of Cerro Alegre and walk to Cerro Concepción, and the stylish Paseo Gervasoni and Paseo Atkinson with views over the bay. Dropping down to the 'plan', the name given to the flat areas of the city, you hop on a trolleybus to Plaza Aduana, taking the lift to Paseo 21 de Mayo where your vehicle is waiting to return you to your hotel after a real taste of life in this magical city.

## Isla Negra

Day 14 B You are driven through the coastal towns of Algarrobo and El Quisco to visit Pablo Neruda's 'Isla Negra' oceanfront home, restored and open for visitors.

 $\mbox{\bf Day 15}\ \mbox{\tt B}$  You are taken to Santiago airport for your overnight flight back to the UK.

If you have more time you could fly to Easter Island, take an expedition cruise, or stop at Iguazú Falls on your journey home.





ggested design for a tailor-made holi

# Wine Route of Chile

Fine wines. Fine experiences. Fine lodgings. A lively blend of old and new wineries.

### Santiago

Day 1 Arriving in Santiago in the morning you are met at the airport and taken to your hotel to drop your bags and begin your introduction to the city. A walking tour around key sites in the historic centre is followed by the boulevards of fashionable Providencia and Las Condes. You return to your hotel with time to relax, visit an art gallery or museum, or independent sightseeing.

For the next 4 days you are met each morning and driven to two wineries where we will have reserved your choice of their tours and tastings. After lunch you are driven safely to your hotel.

# Maipo Valley

Day 2 BL Today you are picked up from your hotel to visit two vineyards in the Maipo Valley, about an hour south of the city.

Viña Perez Cruz A tour of the winery with a choice of tastings. Viña Santa Rita After one of a wide choice of tours you lunch at the restaurant which is a national monument.

You return to Santiago.

# Colchagua Valley

**Day 3** BL The Colchagua Valley, one of Chile's best wine growing areas, lies about 2 hours south west of Santiago.

Casa Silva A tour of Colchagua's oldest winery with a tasting.

Viu Manent You take lunch in the colonial house, and tour the vineyards by horse-drawn carriage.

Tonight you stay in the Colchagua Valley at an upper range hotel.

## Colchagua Valley and Valparaíso

**Day 4** BL Your journey through the Colchagua Valley continues to two more wineries before you end the day in Valparaíso.

Casa Lapostolle Traditional French techniques with a tasting.

Viña Montes Lunch and tour this modern eco-winery

You are driven north to Valparaíso on the Pacific coast to your upper range hotel on the city's iconic hills with views across the bay.

## Casablanca Valley

Day 5 BL You are collected from your hotel and taken with your quide to the Casablanca Valley, to vineyards not far from the coast.

Matetic Vineyards A comprehensive tour followed by a tasting and a lunch drawing on their equilibrium EQ theme.

Kingston Family winery Tour the winery, and a tasting on their

terrace of four wines paired with cheeses and artisan chocolates.
You return to Valnaraiso.

**Day 6** B At leisure in Valparaíso until you are driven to Santiago airport (about 1½h) for your flight to the UK.

To extend your stay we would recommend more time at Matetic for its countryside setting, nice pool, good restaurant and horse-riding, walking and agro-tourism options.

35





20 DAYS / 19 NIGHTS Suggested design for a tailor-made holiday

# Chile, Bolivia and Peru

One of the most inspiring journeys in Latin America. All the key sites of the Andes: Atacama, Uyuni, La Paz, Lake Titicaca, Cusco, the Sacred Valley and Machu Picchu–the Lost City of the Incas.

### Santiago

Day 1 You are met on arrival and transferred to your hotel in the city for the next 3 nights.

Day 2 B An introduction to Santiago, with a morning's guided tour. You stroll the lanes to Santa Lucia Hill, visit the Plaza de Armas, and the lively university district. You return to your hotel with the rest of the day free to visit more city sights, such as those on p11.

Day 3 B After a free morning you are picked up at your hotel to visit a winery by the city's edge for their tour to find out about growing grapes and making wine, with a tasting session at the end. Return, educated, to your hotel.

# Atacama

Day 4 B You are taken to the airport and fly to Calama, where you are met and driven to your lodge in San Pedro for 3 nights. In the afternoon you visit the Moon Valley, Death Valley, and Kari viewpoint in time for sunset. A quick dinner at your lodge, then if the skies are right join a group to visit the SPACE astronomy centre.

Day 5 B A tour of the Andes, first towards the Domeyko range, the 'Yerbas Buenas' rock art and the village of Matancilla. Visit Rainbow Valley in muted reds, greens and purples, and the adobe village of Rio Grande. After lunch drive to Toconao, with its little church, cactus wood bell tower and market. On the Atacama salt flat flamingos feed at a lagoon, and you imbibe the sunset.

**Day 6** B Free day. You might stay around San Pedro, explore village lanes or rent a bike to visit the Pukará de Quitor fort or other local sites. There is a good range of guided trips and hikes further afield that we can arrange in advance for you at reasonable extra cost.

# **Bolivian deserts**

Day 7 BLD Acclimatised by your time in San Pedro you travel across the border into the extreme landscapes of the Bolivian deserts, a stunning drive past volcanoes and altiplanic lagoons. You stop at the Green Lagoon, the 'Dali rocks' and the 'stone tree' en route to your desert lodge at Ojo de Perdiz.

Day 8 BL An early start for the Sol de Mañana geysers, at their best in the cold dawn air, and continue to Laguna Colorada, then begin a road trip through some of the world's most breathtaking landscapes. You pass below Volcano Ollague, through the Valley of Rocks, and cross the vast Gran Pampa Pelada, roamed by vicuña and ñandu with just a few scattered villages. Towards the end of the day you arrive at the mining town of Uyuni beside the immense salt flats. Once a railway junction and Bolivia's gateway to the world, its trains stand rusting and abandoned in their graveyard, which you visit. Overnight at Uyuni or upgrade to a 'salt hotel'.

# <u>Uyuni Salt Flats</u>

Day 9 BL A full day tour of the Uyuni Salt Flats, the 'Salar de Uyuni', the largest in the world. At the tiny hamlet of Colchani the local people bring salt dug from the salt flat—arranged in small pillars

to dry, bagged for sale for cooking, or in piles of cut blocks for building. In the dry season, usually late March-late November, you drive out on the salt flats to one of the small islands with astonishing views across the whiteness. Giant cacti grow here and viscachas scamper away as you approach. At other times the salt flats flood and form a mirror that reflects the sky from horizon to horizon. Driving on the salt flat is not permitted at this time.

### <u>La Paz</u>

Day 10 B Fly to La Paz this morning, and take the cable car with spectacular views of La Paz and the Cordillera Real mountain range as you descend to the city. Your local guide takes you to explore this world of magic, fresh scenes unfolding around each corner. You visit some of the key landmarks: the Church of San Francisco, the infamous 'witches market', past grand government buildings and the imposing cathedral, and wander narrow cobbled streets to La Paz's best museums on Jaén Street with colourful colonial facades, and some of the more upmarket residential areas. You drive out to the extreme landscape of the Valley of the Moon, where spires of clay reach to the sky, and return to your hotel in the late afternoon.

**Day 11** B Day free to explore La Paz, or we can arrange a guided excursion for you.

## Lake Titicaca

 $\begin{tabular}{ll} \textbf{Day 12} & B & Journey into Peru by tourist bus (there is a private option) \\ to Puno on the shore of Lake Titicaca for 2 nights. \\ \end{tabular}$ 

Day 13 BL A full day boat trip on Lake Titicaca. You first visit the floating reed islands of the Uros community, where you walk on the reeds and learn about their extraordinary way of life. Sailing onwards you reach the rocky island of Taquile, home to people of different descent who are masters of textiles and proudly wear colourful traditional clothes. It is a steep puff up a well paved slope to their village at the top of the island where a traditional lunch is served with a panoramic view of Lake Titicaca. Sail back to Puno.

## Cusco

Day 14 BL You are taken to the bus station for a 200 mile journey across the altiplano to Cusco (also possible by train). Your tour bus stops at Pucara, which produces the pottery bulls that bring luck to every roof in the Andes, at Racchi for the impressive temple of Wiracocha, and a beautiful chapel at Andahuaylillas. Ending a memorable day you are taken to your hotel in Cusco for 2 nights.

Day 15 B Your guide meets you at your hotel for a private tour of important Incan sites around Cusco. At the great temple fortress of Saqsawaman you walk among massive Incan walls at the jaguar's head of Incan Cusco, with wonderful views across the city and beyond. At Qenko you enter passages carved in a sacred rock to a revered divining stone. You visit Incan baths at Tambo Machay, a mountain spring cascading from a channel at just the right height for a (rather short) Inca to enjoy. At Puca-pucara you see a lovely

example of a classic Inca'tambo' of the kind that marked each day's journey on roads throughout their empire. In the afternoon you stop by the church of San Cristobal for a panorama of Cusco, and visit the bustling St Peters Market—its stalls laden with Andean produce. You visit Qoricancha, the most important Incan temple, its temple walls once lined with gold. In the oldest part of Cusco you walk down a lane beside the palace of Inca Roca, a magnificent example of intricate Incan 'pillow' stonework, emerging at the Plaza de Armas where your guide shows you around the Cathedral.

# The Sacred Valley of the Incas

Day 16 BL On your drive into the Sacred Valley, you stop at a weaving co-operative where wool from llamas, alpacas, vicuñas and guanacos is spun, dyed and woven into traditional textiles. You visit the Incan fortress overlooking the little town of Pisac, and browse the market before continuing to your hotel for the night.

Day 17 BLD This morning your guide shows you other sites around the Sacred Valley including the magnificent Incan fort of Ollantaytambo, with temples, observatories and fine stonework, Incan terrace circles at Moray high on a plateau with spectacular Andes views, and salt pans above Maras stepped into the hill. You board a late afternoon train to Machu Picchu Pueblo below the Incan citadel, and are helped from the station to your hotel.

## Machu Picchu

Day 18 B First thing this morning, or later if you wish, you take the bus up to the ruins of Machu Picchu for your private guided tour of the 'lost city of the Incas'. Catching a bus back down the mountain you board the train back to the Sacred Valley, where you are met and driven to your hotel in downtown Cusco.

# <u>Lima</u>

Day 19 B A leisurely start in Cusco with free time before you are driven to the airport to fly to the capital Lima on the Pacific coast.

Day 20 B You are collected for a private tour visiting the 'Love Park' atop an ocean cliff, the pre-Incan adobe pyramid of Huaca Pucllana, Plaza de Armas with the government palace and city hall. You visit the cathedral and Santo Domingo convent with your guide. Later you are driven to the airport for your flight to the UK.





This is one of our special small group journeys with fixed departures at the best seasons for travel. You join together with likeminded travellers and brilliant local guides for a memorable and convivial holiday. Good value, honestly priced, lots included and no hidden extras. 'Chile Odyssey' connects with British Airways direct flights from London.

16 DAYS / 15 NIGHTS Small group holiday, with fixed departure dates

Small group holiday

# Santiago and the Central Valley

Day 1 Flying to Chile on your chosen airline, you are met at the airport and driven to the hotel in Santiago. Those arriving in the morning can join a casual afternoon stroll with a local guide in the leafy streets and parks of the stylish Lastarria neighbourhood.

Day 2 BL With everyone now assembled, our local guide takes us for a tour of the main sights of Santiago. We ride a funicular railway up San Cristobal Hill for views of the city against the backdrop of the snowy Andes. We visit the Plaza de Armas with the city's key public buildings: Cathedral, City Hall, National Historical Museum, and Central Post Office. We visit the Mercado Central, with lots of options for a light lunch below its vaulted iron and glass.

In the afternoon we drive to a vineyard close to the city where we are shown the stages of cultivating vines, harvesting the grapes and making wine. We are invited to a tasting of red and white wines. We return to Santiago for the evening.

## <u>Valparaíso</u>

Day 3 B Driving through the Casablanca wine valley to the Pacific, we arrive in Valparaíso Chile's, characterful second city—a UNESCO World Heritage Site. We see its main sights, ride funicular elevators, explore lanes of bright-painted houses, and call in at the grand Palacio Baburizza art gallery looking out to the bay. Later we visit Neruda's 'La Sebastiana' (see box on p12) and return to Santiago.

# **Atacama Desert**

**Day 4** BD We fly north with spectacular views along the Andes to the dusty mining town of Calama in the Atacama Desert, where we are driven across a dry barren landscape to the village of San Pedro de Atacama for 3 nights. After settling in at our lodge, we visit the Moon and the Death Valleys in the late afternoon, and watch the sun set over the *Cordillera de Sal* from Kari viewpoint. After an early dinner together we dress warmly to visit the SPACE astronomy centre to join others for an evening travelling around the night sky with powerful telescopes to see moon craters, planets, double stars, star clouds, and distant galaxies.

Day 5 B This morning we travel into an Atacama desertscape to walk in canyons of coloured rock to a site where ancient cultures left carvings and petroglyphs. We return to our hotel then in the mid-afternoon we drive to Toconao's village square with its simple church and cactus-wood bell-tower dating from 1750. We continue

# Join a small group holiday

This small group trip (maximum 12 participants) has been carefully designed to make the most of your time away, and with attention to what makes group travel work best for everyone on the trip. Our clientele is predominantly from the UK, we offer honest pricing with no hidden extras, and no single supplements for solos willing to share. For dates, prices and further details of this tour and other Geodyssey small group holidays, please see the insert that accompanies this brochure or visit www.geodyssey.co.uk/groups.

onto the wide expanse of the Atacama Salt Flat to a lagoon where flamingos feed while we enjoy the sunset.

**Day 6** B A pre-dawn start to travel into the high altiplano to Tatio Geysers, spurting steam into the cold morning air. We stop beside streams and wetlands busy with birds and call at the village of Machuca on our way back. The afternoon is free for a stroll, a bike ride to the Pukara de Quitor fort, or time in San Pedro.

### Chilean Lake District and Chiloé Island

**Day 7** B Returning to Santiago we fly on to Puerto Montt in Chile's Lake District where we are driven to the pretty lake town of Puerto Varas for 3 nights. We settle in, with views across Lake Llanguihue.

Day 8 BL A gorgeous day, pausing at beautiful Petrohué Falls, a succession of cascades over volcanic rock, before we board a comfortable modern boat for the cruise across Lake Todos los Santos to Peulla, an eco-village in stunning countryside. We lunch here and later return across the lake with the snow-capped Osorno and Tronador volcanoes in front of us.

Day 9 BL We catch a public ferry across a narrow strait to Chiloé (stay on deck to see seabirds, with the chance of dolphins too). Chiloé is an island of farming and fishing traditions, full of myths and legends. We visit Dalcahue, renowned for crafts in wool and wood, Castro with its *palafito* houses on stilts, and a beautiful example of Chiloé's wooden churches at Nercón.

# The Far South: Puerto Natales & Torres del Paine

Day 10 BL We fly from Puerto Montt direct to Punta Arenas beside the Strait of Magellan in the far south of Chile. Driven north across the Patagonian steppe we reach the small town of Puerto Natales by the shore of Last Hope Sound with views of mountains and glaciers into the far distance. There is free time to look around this friendly outdoorsy town, our base for 4 nights.

Day 11 BL At nearby Puerto Bories we join a cruise along Last

Hope Sound, a very scenic journey through Patagonian landscapes. If the weather is kind, we have long views of mountain sierras, waterfalls, and forests that give way to sheep farming estancias. Along the shore we should see black-necked swans and colonies of cormorants. We reach a point below Balmaceda Glacier, which descends from the Southern Ice Field and calves small icebergs in startling blues into the Sound. At little Puerto Toro we disembark for a walk of about an hour through native *coigue* woods to reach a stunning viewpoint near the snout of Serrano Glacier, creaking and cracking in the remote silence.

The boat continues to a small estancia for a traditional *asado al palo*, 'lamb on the cross', roasted by an open fire. We can experience life on a sheep farm, and walk or ride horses on its lakeside steppe.

**Day 12** BLD This morning we drive into Torres del Paine NP, undoubtedly one of the world's most beautiful national parks with its forbidding granite towers, jagged peaks, dramatic glaciers and

lakes. We pause on the way to explore the Milodon Cave, a huge cavern where the remains of giant sloth were discovered, then enter the western side of the park.

We visit Lago Grey and walk across a sturdy hanging bridge and along a shingle shore to a wooded promontory of *lenga* trees with long views of Grey Glacier. We tour the centre of the park—Salto Chico, Lake Pehoé, Salto Grande, Lake Nordenskjöld and Lake Sarmiento—with changing views of the towering mountains. A spectacular day.

Day 13 BLD We plan an active day in Torres del Paine today choosing a walking route to suit the group, perhaps in the east of the park. Keen walkers can arrange with us in advance to try the famous strong trek to the base of the Towers with their own guide, at an extra cost. Those who prefer a more gentle day can travel with the group but avoid the walk itself, or be based at the hotel.

# Punta Arenas

Day 14 B We drive back to Punta Arenas for a short walking tour in this intriguing city. We pass the house of Bruce Chatwin's uncle Charlie Milward, and end at Shackleton's Bar, patronised by the heroic explorer during his quest for a ship to rescue his men trapped in the Antarctic ice. Overnight in Punta Arenas.

# <u>Santiago</u>

Day 15 B We continue our tour of Punta Arenas at the Salesian Museum which documents the lives of indigenous Fuegian people, the Selk'nam and Yámana.

In start contrast we visit the lavish European-style palace of Sara Braun, completed in 1905 by the first woman boss of major sheep *estancias*. Saying a fond farewell to Patagonia we catch the afternoon flight to Santiago.

**Day 16** B Free time in Santiago until we are each taken to the airport for our night flights home.

# Extensions

Consult our specialists for a choice of extensions in the south including a visit to a King Penguin colony on Tierra del Fuego, time at a remote lodge on the Beagle Channel, or cruises in Chilean fjords, Cape Horn or Antarctica. From Santiago, you could visit Easter Island or Iguazú Falls.







# On the Road in the Lake District and Patagonia's Far South

Time to explore. A superb trip with great experiences, made easy by good conditions for careful confident drivers.

Day 1 You are met off your flight and taken to your hotel in Santiago. Your English-speaking guide gives you a brief introduction to the area by your hotel, restaurants and things to see. You have the rest of the day free to explore or relax.

### Poetry and wine

Day 2 BL A lovely introduction to Chile before you get behind the wheel: a full day shared tour travelling out from the capital to the Pacific coast to visit the poet Pablo Neruda's 'Isla Negra' beach house in a landscape of eucalyptus and pine reminiscent of the south of France. The tour continues to a winery in the Casablanca Valley for lunch and a guided visit to hear about the process of wine making from growing to harvesting, vinification and tasting. Chile has a strict zero alcohol rule for drivers, so this may be your only opportunity for wine at lunch. Return to Santiago.

Day 3 B You are collected from your hotel for your flight to the town of Temuco in the northern Lake District where you pick up your hire car for the 2hr drive to Pucón on the shores of Lake Villarrica—a major centre for adventure activities such as whitewater rafting or hiking the Villarrica volcano.

Day 4 B Having a car gives you plenty of options around Pucón. Huerquehue NP is a beautiful protected area of forests and lakes with walking trails in gorgeous surroundings, and views to Villarrica volcano. In town you can arrange rafting or kayaking on the river Pucón, mountain biking and horse riding.

Day 5 B Drive 3h south through Villarrica NP (where you might break your journey at hot springs) to Huilo Huilo, an awardwinning private reserve combining conservation, research and ecotourism in Valdivian rainforest straight out of The Hobbit. A collection of fantastical buildings reflects the setting: the Magic Mountain, the cantilevered Nothofagus Hotel, Mushroom Kingdom Lodge, forest cabins and tree houses. Conservation projects include the *huemul*, or southern Andean deer, Darwin's frog, and the tiny Colocolo opossum.

This region is notable for its strong heritage of Mapuche and

Day 6 B There are self-guided walks within the reserve or the lodge can arrange guided biking or rafting, an exhilarating network of canopy zip lines, visits to Huilo Huilo falls, and more.

Day 7 B Puerto Varas, where you stay 2 nights, is around 300km direct on Ruta 5, but you should turn off to drive a little further via Frutillar, a civilised lakeside town with German heritage opposite

snow-capped Osorno volcano. The town hosts an international music festival in late January and early February.

Day 8 B Free day. You might head east beside Lake Llanguihue towards Osorno, and visit the beautiful Petrohué Falls. The road continues to Lago Todos Santos and a volcanic beach with views across the lake to the mountain village of Peulla.

# Southern Patagonia–Puerto Natales

Day 9 B In the morning drive to nearby Puerto Montt airport (21km), drop off your car and fly to Punta Arenas in the far south. Collect your second hire car of the trip for the 250km (3h) drive across the dry grassland of the Patagonian steppe (look for rheas and guanacos) on your way to Puerto Natales on Last Hope Sound.

## Torres del Paine

Day 10-11 B Two full days to explore the spectacular scenery in and around Torres del Paine from Puerto Natales. Fill the tank and buy a picnic lunch and snacks before you set off into the park by car. You could tour by road, perhaps including a boat ride past icebergs to Glacier Grey, or go walking or riding.

Walks in the park vary from strenuous full day treks that need an early start from Puerto Natales, to easy circular walks of an hour or two. A fee is payable at the park entrance. Other options include the boat trip from Puerto Natales to Balmaceda glacier, best prebooked so let us know in good time to do this.

You might visit The Singular at nearby Puerto Borries for dinner

Day 12 B Either spend the morning in the same area or drive straight to Punta Arenas—well worth a few hours' sightseeing.

# Tierra del Fuego

Day 13 B An early start to make sure you are at the terminal for the morning car ferry from Punta Arenas across the Strait of Magellan to Tierra del Fuego.

You arrive at a landing stage close to the quirky town of Porvenir. There should be time for lunch in town before driving to the shores of Useless Bay to a colony of King Penguin, one of most accessible places in the world to see these spectacular creatures. The reserve is closed on Mondays. Return to Porvenir for the night.

Day 14 B Most of the morning in Porvenir—you could visit its small ethnographic museum—before you must be back at the landing stage for the ferry back to Punta Arenas. Afternoon free.

Day 15 B Drop your hire car at the airport and fly back to Santiago, where you are met and transferred into the city for one night.

Day 16 B Morning free to see the city before you are collected back at your hotel in time for your international flight home.



# Driving the Carretera Austral

An adventurous, but very do-able, week-long road trip travelling the pioneering road deep into true wilderness. Readily expanded or extended.

### Balmaceda to Coyahaique

Day 1 You fly from Santiago to Balmaceda in the northern section of Patagonia's Aysén region, pick up your car and begin your adventure with the short drive north to Coyhaigue, the only proper town in the whole region. The 45km journey on paved road takes around 1 hour—an easy introduction to driving in this part of Chile.

Check in at your hotel and explore Coyhaique. Around the pentagonal *Plaza de Armas* there is an artesan market and shops for jewellery, leatherwork, weavings, pottery and wood carvings. The town's Patagonian Museum includes photo displays on the Carretera Austral's creation, engineering and construction.

## Coyhaique to Puerto Guadal

Dav 2 B A beautiful 5h drive south on a road that becomes one the most scenic in South America.

You drive back towards Balmaceda but turn to enter the Cerro Castillo reserve. Thick forests and 2000m peaks replace the low hills and pampas with which the day began. The road follows a winding course with Cerro Castillo (2675m) in and out of view ahead. Keep your eyes open for the elusive *huemul* deer. Mountain ranges with hundreds of icy peaks appear in the distance to the south, as you enter beech woods along the wide valley of the Ibanez river and arrive at little Villa Cerro Castillo. After this village the roads are unpaved and conditions more rugged. Weather from the mountains can flip from glorious to shocking and back again in no time. Drive with extra care.

Through scenery that grows more and more impressive you turn down a side valley that leads below the Erasmo snowfields high on your right, then beside the Murta river which flows into Lago General Carrera. You follow the lake's western shore to the hamlet of Puerto Rio Tranguilo, perhaps at a good time for lunch. 5km further at Bahia Mansa boat trips visit the 'Marble Cathedral' and 'Marble Chapels' formations in a large vein of pure marble that crosses the lake. The 'cathedral' is a steep-cliffed promontory jutting over the lake and the 'chapels' are niches sculpted into its base by the water. Swirling striations of marble and the play of sunlight off water that is sometimes turquoise, sometimes emerald, conjure special effects. Take a boat trip if the lake is not too choppy from the day's winds, otherwise return for calmer morning waters. Kayaks are available for experienced paddlers: be wary of rapidly changing conditions.

Leave time for your onwards journey—with fine views across Lago General Carrera—to Puerto Guadal, beautifully situated at the south west corner of the lake, where you stay the night.

# Puerto Guadal

Day 3 B Puerto Guadal is a hub for a huge array of outdoor activity: scenic walks, longer treks, kayaking on the lake, river rafting, horse-riding through forests to a scenic lookout with views

across the lake to the Northern Ice Field, and fly fishing for trout, landlocked salmon, and *peierreves*. 5km from town at Maguis Falls a series of cascades tumble through the forest. You could go hiking by yourself, or we can book escorted trips for you in advance.

You could instead spend the day driving the 'Valle de los Exploradores'—a 170km circuit between Lago Tranquilo, La Nutria Falls, Lago Bayo, Exploradores Park and the Exploradores glacier.

### Puerto Guadal to Caleta Tortel

Day 4 B Today is one of the most scenic drives you may ever experience as you continue 203km to the southern corner of the Aysén region. A viewpoint on the road looks out to where the clear blue waters of the Baker River cascade down a wide cataract to be joined and turned turguoise by the milky Nef river. Driving beside Lake Cochrane and through jumbled foothills along the Baker River you continue through the little settlement of Cochrane with the low Cordon Esmeralda mountains ahead. You pass four lakes in succession, each backed by mountains, in landscapes of untouched wilderness as your little road threads its way through low woods and beside small bubbling rivers.

Joining the banks of the Baker River again, now a magnificent swathe of water through the mountains, you suddenly arrive at Caleta Tortel, a fishing village in isolated splendour on Baker Fjord. The fjord, which is ringed by mountains and cypress forests, is fed from the north by the huge Northern Ice Field and from the south by the *qinormous* Southern Ice Field. Incidentally there is no road on the planet west of you right the way round to Argentina. Overnight in Caleta Tortel.

# Caleta Tortel to Cochrane

Day 5 B You can choose to spend most of the morning in Caleta Tortel (or add a day to your trip for long boat trips to Glaciers Steffens or Jorge Montt) before turning back north to Cochrane, or you can head back early to explore sights around Cochrane Lake, Tamango Reserve and San Lorenzo Hill. Overnight in Cochrane, a good stop for fuel and groceries.

# Cochrane to Puerto Guadal

Day 6 B A short 75km drive to Puerto Guadal leaving lots of time for its adventures. You could raft grade II rapids on the Baker River. bike forested trails to a 'hidden mine', try the strenuous Meliquina Lake trek or something less demanding, or head for the mountain of fossils past Puerto Guadal with breathtaking views of the San Lorenzo and San Valentín peaks. Overnight in Puerto Guadal.

Day 7 B Driving straight back to Balmaceda airport (241km), you return your hire car and either fly back to Santiago, or to Puerto Montt for the Lake District, or down to Punta Arenas and the Far





# Multi-Active Chilean Lakes and Patagonia

Leave the city behind and go hiking, biking, kayaking and rafting in Chile's wild landscapes and untouched nature. Readily adaptable to different levels of energy and skill.

Day 1 You are met off your flight and taken to your hotel in Santiago, your English speaking guide giving you an introduction to the area around your hotel, nearby restaurants and things to see and do. After your brief tour, you have the rest of the afternoon free to relax or explore the city.

### Aconcagua Valley

Day 2 BL An early start this morning for a brilliant day walk to the summit of La Campana in the Aconcagua Valley, through the country town of Olmué to arrive at the entrance to Campana NP around 9am. The trail takes about 5 hours up, and the views from the top are amongst the most spectacular in the region. On clear days you should have good views of Aconcagua to the east, the highest mountain in the Americas at 6965m, and the Pacific Ocean to the west. A perfect introduction to Chile. After a picnic lunch the descent should take about 3 hours, then return to Santiago.

Day 3 B You are driven to Santiago airport for your flight to Castro. on the remote island of Chiloé. Direct flights to Chiloé do not operate every day, the alternative is to nearby Puerto Montt and a transfer by road and ferry to Castro. You are dropped at your hotel in town, where you are free for the rest of the afternoon.

Day 4 B Tantauco NP is the largest on the island and has over 150km of walking trails. Leaving early from Castro you head south with your local guide towards the Yaldad area, beginning the hike through dense forests before eventually arriving at the Yaldad Lagoon. This trail is a good introduction to the flora and fauna of Chiloé's unique ecosystems with an array of native plants and regional mammals such as Chilote fox, pudú (the world's smallest species of deer) and the huillín or southern river otter.

Day 5 B With your guide you head north from Castro towards Chepu for some kayaking. After a safety briefing you start to paddle on the river Chepu along its estuary to the Pacific, through a 'qhost forest' formed in 1960 when the land sank by 2m in an earthquake, a dramatic and peaceful scene with fantastic birding. You have around 3 hours on the water, then a boat ride to Punihuil Bay and small islets that support a nesting colony of Humboldt and Magellanic penguins between November and March. After a typically Chilote lunch return to Castro.

# Lakes & volcanoes

Day 6 B Taking the ferry to the mainland, you are driven to lakeside Puerto Varas, the centre of the Chilean Lake District, with fantastic views across Lago Llanguihue to the snow-capped cone of Osorno volcano-vour target for tomorrow.

Day 7 B Around the lake to Vicente Perez Rosales NP, passing Cascadas, then by dirt road to the start of a fairly strenuous guided hike on the flank of Osorno Volcano below its magnificent cone.

You trek, partly through native forest, emerging to incredible views of Puntiagudo and walk on to 1100m at the pass between Osorno and Picada North. Stop for lunch as views begin of Tronador in Argentina, highest in the area, and Lake Todos Los Santos to which you gently descend, crossing lava channels onto flatter areas and arriving at a wild beach for a dip before walking on to your waiting vehicle. Return to your hotel in Puerto Varas.

Day 8 B Stretch some different muscles today with a bike ride along the shore of Llanguihue to the German settlers' town of Frutillar north of Puerto Varas, a cycling distance of around 30km on a mix of dirt and paved roads, with the prospect of fantastic views of Osorno throughout. The return to Puerto Varas is by van, unless you would prefer to ride some or all of the way back.

Day 9 B Off at 08.30 to join a rafting trip on the Petrohué River. The start is guiet enough to practise some paddling techniques and enjoy stunning views before the pace of the river accelerates for an exhilarating ride through grade 3 and 4 rapids. English speaking guides are on hand throughout the trip. Safety equipment is provided and there is a briefing before you take to the water.

Day 10 B Transfer to the airport at Puerto Montt for your flight to Punta Arenas in southern Patagonia, where you immediately head north across the steppe to Puerto Natales on the shore of Last Hope Sound where the scenery dramatically changes to the mountains, lakes and glaciers of this part of Patagonia.

Day 11 BL Today you enter Torres del Paine NP, for the iconic hike to the tarn in front of the Towers themselves. You leave your hotel in Puerto Natales at 8am or before reaching the park entrance at Laguna Amarga and continue to the start of the trail. The first section rises quickly and then follows the river along the Ascencio valley, partly forested, before a very rugged steeper section across a boulder field finally emerges up at the lagoon, with the huge granite spires of the towers starkly opposite you. You have some time to enjoy the stunning setting before returning by the same trail. The total walk time is around 6h. Drive back to Puerto Natales.

Day 12 BI Pick-up from your hotel and transfer to the dock to start your day cruise along the Last Hope Sound towards the Balmaceda and Serrano glaciers. Look for black-necked swans, cormorants, grebes and others. Icebergs appear as you arrive below the majestic Balmaceda glacier. Continue to a landing where you disembark for a short walk through a lush Patagonian forest to the foot of the Serrano glacier. After lunch you sail back for a final evening in Puerto Natales.

Day 13 B Today you are transferred from Puerto Natales to Punta Arenas airport in time for your flight back north to Santiago. You then have one final night in the Chilean capital.

Day 14 B You are driven to the airport for your flight to the UK.



# Day Walks in Southern Patagonia

Jaw-droppingly good day-walks in Argentina and Chile in Patagonia's spectacular scenery. Stretch your legs. Get fit. Enjoy a good dinner and a great night's sleep in a comfortable bed.

### **Buenos Aires**

Day 1 You are met off your overnight flight and taken to your city hotel for 2 nights. Your guide takes you to some of the landmarks, such as Plaza de Mayo and the Obelisk and to explore San Telmo, La Boca, stylish Palermo, Parisian Recoleta, and Puerto Madero.

Day 2 B Free in Buenos Aires for museums, galleries, shops and cafes. There are lovely city parks and the Costanera Sur nature reserve. We can suggest tours to suit your interests, we can recommend restaurants, and perhaps an evening tango show.

# El Calafate and Perito Moreno Glacier

Day 3 B You are picked up from your hotel for your flight to El Calafate and your first taste of Patagonia. You are driven to your hotel in town or by the lake shore. The rest of the day is free.

Day 4 BL You team up with a local group for a day's adventure at the Perito Moreno Glacier, by road and then boat across the 'Brazo Rico' of Lake Argentina. Supplied with crampons you are taught to walk on ice before a mini-trek on the glacier, beside extraordinary ice formations, deep crevasses, and small lagoons in shades of blue. You loop back through Magellanic forest, sail to the dock and transfer to the main visitor area for impressive views of the glacier from its range of catwalks. Overnight in El Calafate.

The mini-trek on the glacier is 'moderate', for ages 10-65. About 11/2h is spent on and around the ice, in aroups up to 10. When adverse conditions prevent trekking on the ice you walk in other areas.

Day 5 BL An early start for the boat across Lake Argentina to Estancia Cristina, founded in 1914 and beautifully set by the lake in a remote valley below Andean peaks. By 4WD up a long rough track you crest a ridge and set off walking to emerge beside the massive Southern Patagonian Ice Field stretching to the northern horizon, with serried Andean peaks to the west, and the mighty Upsala Glacier separating for its journey down into Lake Guillermo to the south—a view that will stay with you forever. In this remote world you start a magnificent 14km hike on a rough trail beside the ice field, then into the *Cañadón de los Fósiles*, a rugged canyon scoured by glaciers revealing marine fossils that include belemnites and ammonites. Condors eyed us from their cliff-edge roosts when

we did this walk. You arrive back in El Calafate in the early evening.

The trek is moderately challenging over uneven terrain, with no turning back, at a pace to catch the return boat. Minimum age 12.

### El Chaltén and Mt Fitz Roy

Day 6 B You are driven around Lake Argentina and along the north shore of Lake Viedma. As you near the rufty-tufty village of El Chaltén the Fitz Roy massif stands straight ahead in an iconic view. We suggest you drop your bags at your hotel and take the easy self-quided hike to Mirador de los Condores.

Day 7-8 BL Two free days in one of Argentina's very best hiking areas. We recommend the classic Laguna de Los Tres trail to the lagoons below the ring of mighty Fitz Roy peaks (a challenging 9hr trek). There are many other self-guided trails of varying lengths.

Day 9 B A morning free in El Chaltén then transfer to El Calafate. Comfort stop at La Leona, the roadhouse where Butch Cassidy and the Sundance Kid holed up after robbing a bank in Rio Gallegos.

## Torres del Paine

Day 10 BD You cross into Chile, a journey of 4-5hr across Patagonian steppe as the outline of Torres del Paine comes into view, to your chosen expedition lodge to stay 3 nights with all meals and your choice of guided expeditions, see p42-43.

Dav 11-12 BLD Two full days of walks, rugged treks, and activities ranging over many areas of the national park and around.

# Santiago and the Central Valley

Day 13 B Transfer to Puerto Natales, or further south to Punta Arenas, fly to Santiago to be met and taken to your hotel in the city. Day 14 B A private guided tour of the city, strolling lanes to Santa

Lucia Hill and in the lively Lastarria neighbourhood. You cross to bohemian Bellavista, and take the funicular for a panorama across the city to the Andes. In the afternoon you visit Concha v Toro's mansion, vineyards and cellars, ending with a short wine tasting.

Day 15 B At the appropriate time you are transferred to Santiago airport in time for your flight onwards or home overnight.



7 DAYS / 6 NIGHTS

# The 'W' Trek

The undisputed star of Chile's many treks. For serious trekkers. Nights in mountain hostels.

### **Puerto Natales**

Day 1 You are met off your flight to Punta Arenas and driven to Puerto Natales by Last Hope Sound. You overnight in the town.

**Day 2** BD You are picked up from your hotel for the drive north into Torres del Paine NP and up to a mountain refuge where you spend your first night in the park ready for the start of your trek.

Day 3 BLD A spectacular day on the park's most famous trail. Start with a tough upwards hike on broken ground carrying your pack. As the trail levels you check-in your pack at El Chileno refuge. With your daypack walk by a mountain river, cross a bridge into a magical forested area, rising again across a difficult boulder field to crest a ridge to find the immense Towers facing you across a lagoon. Rest and revive before the return to overnight at El Chileno.

# El Chileno to Los Cuernos

Day 4 BLD This moderate trek ending at Los Cuernos Refuge is one of the most scenic and varied on the route, with fantastic views throughout over Lake Nordenskjöld and of hanging glaciers.

# The French Valley

Day 5 BLD A strolling start to Camp Italiano, leave your pack and continue with a daypack as you climb into the French Valley, with its hanging glaciers and spectacular look-outs at Frances Glacier and Britanico. Collect your pack on the return and continue to Paine Grande Lodge at the end of a long and beautiful day.

8-9h 22km Medium

# Glacier Grey

Day 6 BL Trek all the way to the look out in front of Glacier Grey one of the most impressive glaciers in this part of Patagonia. There are great views around the halfway mark, then another 11/2h to the most spectacular views of the glacier, Cordón Olquín and ice floes on the lake. Return to take a ferry across Lake Pehoé where you are met and driven back to Puerto Natales to stay the night.

Day 7 B You are taken to catch the bus to Punta Arenas to stay the night before moving on to your next destination.



# Los Dientes de Navarino

Deep deep down in the south, across the Beagle Channel, lies the rugged Isla Navarino, whose dramatic rock towers rise from nothing to 1000m in next to no time. Beyond is Cape Horn, then

The 4-day 'Los Dientes de Navarino' is the world's southernmost trek, a 55km circuit in a remote and magnificent wilderness. Seasoned Patagonia trekkers hold this route in awe, though it is little known outside the region. It is not to be undertaken lightly.

From the small town of Puerto Williams the trail leads south, passing through *lenga* forest and climbing to a broad ridge with magnificent views along the Beagle Channel to Ushuaia. You cross a plateau below the highest peaks seen across a valley dotted with lagoons, and soon camp. The trail ascends across scree and rock to a pass between two towers and enters the southern side of the island, with views to Cape Horn, and down to the next camp beside a lake with panoramic views of the *Dientes* range. The next two days walking is through magnificent scenery, moderately easy with some boggy areas. At any time walkers can be exposed to unstable weather conditions, including high winds, rain and snow—and swooped on by condors! Favoured months are December to March.

GEODYSSEY | CHILE T: 020 7281 7788 www.geodyssey.co.uk/chile

15 DAYS / 14 NIGHTS uggested design for a tailor-made holiday

# **Chilean Expedition Lodges**

Minimum fuss. Maximum experience.

Your choice of expedition lodges–Explora, Tierra, Awasi or the independents–in the ultimate landscapes of Atacama and Patagonia. As much exercise as you and your partner each choose: you decide when you are there. Good spas, good food, good sleep. Family friendly. Return renewed.

### Santiago

Day 1 Arrive in Santiago. You are met at the airport and driven to your hotel in Chile's buzzy sensible capital. In the afternoon your guide introduces you to the city with a visit to Santa Lucia Hill and the historic centre around Plaza de Armas.

Day 2 B Free in Santiago. Galleries, design shops, foodie treats.

# Torres del Paine expedition lodge

Day 3 BLD You are collected and driven to the airport for your flight to Punta Arenas or Puerto Natales in the far south. You are met and driven to your chosen expedition lodge in the area. Settle in and plan your next day's activities with the staff. Relax in the spa before dinner.

**Day 4 -6** Al Three days of expeditions from your lodge's range of options. All offer several grades of hikes and horse riding. Some offer biking, high ascents, kayaking and wildlife or photography. Family options are available too.

## Central Valley winery

Day 7 B Travel back to Puerto Natales or Punta Arenas for your return flight to Santiago. From Santiago you are driven you to a top range winery in the Casablanca Valley to relax after the exertions of Patagonia.

Day 8 B Relax at the winery, with a wine tour and wine tasting.

# Atacama expedition lodge

**Day 9** BD Fly to Calama where you are met and driven to your chosen lodge at San Pedro. Settle in, discuss the active options and set out for a mid/late afternoon expedition. Spa. Dinner.

Day 10-12 Al Three days of expeditions of your choosing from your lodge's range. Several grades of hiking, horse riding and overland trips by 4WD are widely offered. Biking, high ascents, hot springs, star-gazing, full moon hikes, bird watching, and other special interest trips are offered by individual lodges. There are family options too.

# <u>Valparaíso</u>

Day 13 B There may be time for a morning expedition before your return flight to Santiago, where you are met. A private driver takes you to Valparaíso for a two night stay.

Day 14 B Your local guide takes you for a morning's walking tour of the city, up funicular lifts, strolling lanes, with views and street art.

**Day 15** B Morning in Valparaíso. You are collected by a private driver and driven to Santiago airport in time for your overnight flight home.

# **Extensions**

If you have more time there are lots of options: our experts will advise. Other expedition lodges include:

Explora Rapa Nui on Easter Island
 Tierra Chiloé on Chiloé Island
 Awasi Iguazú at Iguazú Falls









# ■ Independent expedition lodges

These independent lodges also follow the expedition lodge concept. Look for them on the 'Where to stay' pages for each region:

# Atacama and the North

Alto Atacama

Far south	
Remota	
Patagonia Camp	
EcoCamp	
The Singular	

# Chile ★ ACTIVE CHILE

# Expedition lodge collections

High quality outdoor-focussed lodges in superb settings run on a luxury full-service all-inclusive basis with amazing opportunities for active experiences each day, supported by skilled and experienced guides. There is no need to plan: just turn up. At the end of each day you dine well and sleep soundly. A time to relax, revive, energise, engage, and explore. Ready to relaunch on your return.

# **■** Explora

Explora brought the concept of expedition lodges to Chile-and extended it to Peru and Argentina. Abiding themes are a strong sense of place, lots of activity matched to each guest, healthy food superbly prepared, a good night's sleep. 'Exploration' excursions are shared in small numbers and led by superb guides.



# Explora Atacama

Just outside San Pedro. Farm-chic rooms looking out to the landscape, set around a large yard with stunning architectural main lodge building with excellent restaurant. Large gardens hold four elegant swimming pools. The lodge has its own stables, observatory and hot springs in the hills. Over 40 'explorations' with good guides cover easy and moderate half and full day walks, tough high mountain ascents, riding, biking, and overland vehicle trips, each with up to 8 participants.



# Explora Patagonia

Best setting in the park with stunning views of the Cuernos across Lake Pehoé and a superb all-round experience. Architecturally brilliant use of changing levels and volumes. Spacious bedrooms and cool, relaxed, discreet social areas. Fine restaurant. Excellent staff and service. Walkway to separate spa with saunas, indoor pool and outdoor hot tubs with fine views down Rio Paine. More than 40'explorations' with hikes from easy to tough, riding (own stables), biking, and overland vehicle trips.



### xplora Rapa Nu

Commanding location 8km outside Hanga Roa on Easter Island looking to the ocean from Te Miro One. Set low in the land the architecture responds to the island's contours and the Rapanui culture. 30 comfortable minimalist rooms with stylish decor, large windows to take advantage of views. Excellent restaurant. The range of excursions is extensive, keeping guests busy, as physically active as they choose, and showcasing the very best of the island.

# ■ Tierra

Tierra is a cool younger rival, with 3 lodges all in Chile, all with strong contemporary architecture, and just as superbly run: lots of active choices, great food, high comfort in the rooms. Expeditions, with lots of options, are shared and led by superb guides.



# Tierra Atacama

A top expedition lodge behind high adobe walls just outside San Pedro. Tierra's mantra of cutting-edge contemporary architecture in local materials is to the fore, within landscaped gardens with views to mighty Licancabur volcano. 32 rooms with private terraces, most have great views. Good restaurant and bar, outdoor fire for *asados*. Spa and wellness has indoor and outdoor pools, therapies, yoga platform. Lots of excursions, including several exclusive to the lodge. Excellent staff.



# Tierra Patagonia

Visually superb in its romantic location looking across Lake Sarmiento to the Torres del Paine massif. Stunning aerofoil-inspired architecture, with a single curvaceous space for bar, restaurant, and social areas. Rooms have views to the massif from near full-height full-width windows. The spa has steam room, heated indoor pool with hydro massage, open air hot tub and relaxation zones. Super food: healthy and refined. Full range of active excursions with lively guides. Just outside the park.



# Tierra Chiloe

An architecturally dramatic lodge with superb interior spaces set in Chiloé's wild landscape with views to islands in the Gulf of Ancud. All rooms have giant windows with fabulous views, contemporary wood panelling and local craft work. Expeditions by land and sea include hiking, biking, kayaking, riding, and visits to local villages and markets. The restaurant highlights seafood and Chilotan specialities. The oysters are superb. The spacious spa and wellness area has indoor and outdoor pools.

# Awasi

Awasi offers privacy and exclusivity. Each room is assigned a private guide with 4WD vehicle, allowing guests to explore at their own pace, visiting where they want and in their own time. Awasi is a *Relais & Chateau* member and they pride themselves on their gastronomy.



## Awasi Atacam

Awasi Atacama lies secluded behind ancient walls across a quiet lane in San Pedro. There are just 10 suites using typical local materials that keep interiors cool by day and warm by night. Each has a private shaded terrace and the option of an alfresco shower. Communal spaces have a generous relaxed home-from-home feel with plenty of seating areas and an inviting small swimming pool. As for all Awasi properties, the restaurant is extremely good, the service and staff a delight.



# Awasi Patagonia

Awasi Patagonia lies to the east of Torres del Paine NP in its own private reserve, with views across Lake Sarmiento to the massif. The lodge building and 14 spacious villas are predominantly from local timber. Cabins, raised on low stilts, are widely spaced among lenga woods with views of the peaks, the lake or the steppe from their private terraces and hot tubs. The restaurant is exclusively for guests, many ingredients are from the Awasi garden. The lodge does notable puma conservation work.



# Awasi Iguazu

The first Awasi outside Chile, Awasi Iguazú is 20min from the falls on the Argentine side by the banks of the Iguazú river. The 14 villas are spread out through the forest, with a jungle environment creating natural privacy between them. Each has an outdoor terrace and plunge pool. Interiors feature Guarani textiles and decorations. As with all the Awasi lodges, Iguazú assigns a private guide and vehicle to each reservation and therefore offers the most tailor-made experience in the Iguazú area.

GEODYSSEY | CHILE

T: 020 7281 7788

www.geodyssey.co.uk/chile

GEODYSSEY | CHILE

T: 020 7281 7788 www.geody





Suggested design for a tailor-made holiday

# Wildlife of the Far South

Pumas, king penguins, guanacos, rheas, condors, eagles, flamingos, black-necked swans ... Everyone's wish list of Patagonian wildlife.

## Santiago

**Day 1** Arrive in Santiago, with a short walk with your guide to get to know the neighbourhood near your hotel.

## Patagonian steppe

Day 2 B Back to the airport to fly to Punta Arenas in the far south. You are met and driven across the Patagonian steppe (3.5h) on your way to spend 2 nights in Puerto Natales on Last Hope Sound. Soon into the journey you may spot Chilean flamingo at Laguna del Toro, then look for Darwin's (these days 'Lesser') rhea striding

del Toro, then look for Darwin's (these days 'Lesser') rhea striding quickly across the landscape at your approach. Family groups of female guanaco and their young nibble away at the hummocks of steppe grasses guarded by their dominant male, and you should see a selection of roadside and soaring raptors.

# Bernardo O'Higgins NP

Day 3 BL A wonderful boat trip in Bernardo O'Higgins NP to the head of Last Hope Sound and the Balmaceda Glacier, descending from the immense Southern Ice Field. You may see eagles, osprey and condor, along with Black-necked swans, gulls, grebes, geese, ducks and cormorants. Close to the glacier there are icebergs in brilliant turquoise and the captain should find one of the sound's small groups of South American sealion.

You dock and follow a trail of about 1km through *lenga* nothofagus beech woods, *coihue* and native mahonia to a small lake at the snout of Serrano glacier. Lunch is served at a traditional sheep estancia beside the Sound, with time to walk in the very birdy countryside nearby with superb views when the skies are clear.

# Torres del Paine NP

Day 4 BLD Today you meet your private guide/driver for the next 4 days in and around Torres del Paine NP. On one of these days you are joined by a specialist puma tracker.

Weather and recent sightings may influence which parts of the park you visit. The north east is favoured by large groups of guanaco and is dubbed 'the pumas' larder' by some. It usually offers the best chance of seeing puma, sometimes impressively close. Pumas are secretive and solitary, but present around the massif in good numbers. Best chances for sightings are in early spring (September-October) when they are moving to higher areas as the snow recedes, or in early autumn (late March-April) when females bring cubs down before bad weather closes in.

You should also find Patagonian hog-nosed skunk, hairy armadillo, huemul deer, grey fox on the steppe and the larger red fox in nothofagus forest. Chilean flamingo are seen in several lakes and Andean Condor is just one of the park's 15 raptors.

Day 5-6 BLD Wildlife experiences in or around Torres del Paine NP.

### Punta Arena:

**Day 7** BL A full day with your guide in or around the park and on your way back to Punta Arenas. You might call in at Shackleton's Bar this evening.

### Tierra del Fuego

Day 8 BL You join a guided shared tour, catching a ferry across the Strait of Magellan to the main island of Tierra del Fuego, arriving at the small town of Porvenir. You visit its museum which focuses on the native peoples of Tierra del Fuego, see box on p21.

After lunch you travel by minibus to the shore of Bahia Inutil where a small but growing colony of King Penguins has taken up residence year-round—one of the very few places they are reliably seen outside Antarctica and the subantarctic islands. The adults are majestic: up to 1m tall, with strong orange markings on beak and cheek setting off the pure black of their heads, pure white chests and sleek grey backs. What their young lack in style they make up for in ways only their parents can truly appreciate.

The colony is protected by a special reserve, whose staff provide a short briefing before you approach on foot to a wooden screen at a reasonably close distance. From a path to the shore you can see individual Kings making their way to the water. After a 45min timed visit, you drive over the steppe to catch a car ferry across the narrowest part of the Magellan Strait to Punta Delgada. From here the minibus makes a long journey back to Punta Arenas. You arrive in time for a late dinner and bed after a memorable day.

# Magdalena Islands

Day 9 B Between November and March Magellanic penguins assemble in huge numbers to breed on the Magdalena Islands which lie 2h by boat from Punta Arenas. The colony is protected by a grandly-named reserve, the 'Monumento Nacional Los Pinguinos'.

You join a boat at the dock and land on the islands amid up to 40,000 breeding pairs. The penguins spend much of their year at sea but return to these islands with their life partners to hollow out nesting burrows and raise their young. It is an intense scene at many levels: sight, sound and smell. You can visit the lighthouse museum before the return. While sailing look for Commerson's dolphin, kelp gull, cormorants, skuas and terns.

On your return you collect your luggage and are taken to the airport for your flight to Santiago where you spend the night.

Very occasionally, primarily for weather or tides, the penguin colony boat does not sail; you are refunded, with free time in Punta Arenas.

## Santiago

Day 10 8 From Santiago we could arrange additional days for you to visit Valparaíso or stay at a winery. If not, you are taken to the airport for your international flight home.

Chile ★ NATURAL CHILE





12 DAYS / 11 NIGHTS Suggested design for a tailor-made holiday

# Life in Chile

Step into Chile's natural worlds and ways of life. Walk in forests of monkey puzzle and myrtle. Sample and support rich indigenous Mapuche culture. Experience European traditions adapted to life in Chile. Spend time on the special island of Chiloé, for wildlife, birds, nature and wonderful seafood.

### Santiago

Day 1 You are met on the arrival of your international flight and transferred to your hotel.

Day 2 B A free day for sightseeing, museums and galleries. Bearing in mind some of the places you visit on your trip we can thoroughly recommend the Museo Chileno de Arte Precolombino.

### Temuco

Day 3 B This morning you are collected from your hotel for the short flight to the university city of Temuco, capital of Chile's Araucania region and heartland of the indigenous Mapuche people, whose culture is long threatened though 13% of the nation identifies as Mapuche.

With a guide, you hear something of Mapuche traditions, and you learn about their crafts, weaving, art, music, medicinal use of plants and games such as the exciting hockey-like *palin*. A few words of greeting in their Mapudungun language will be met with great delight.

Pablo Neruda grew up in Temuco. His father worked on the railways, and Neruda's abiding love of trains is celebrated in the *Museo Nacional Ferroviario Pablo Neruda de Temuco* which you visit (unless today is a Monday). It has a great collection of 12 steam locos and 9 carriages that once played their part in Chilean life. Sadly the railway is no longer in use.

# Araucania's Araucarias

Day 4 B This morning you are transferred to the resort town of Pucón on the shore of Lake Villarrica for 2 nights. In the afternoon your local guide takes you walking in the forests on the lower flank of Villarrica Volcano among many of Patagonia's typical trees, the





lenga, coigue, roble, nothofagus, alerce and others, with lovely birds and the chance of other wildlife.

Day 5 BL This morning your guide takes you towards Volcán Lanin to an area of thousand year old araucaria trees. These evergreen 'monkey puzzle' conifers with their umbrella-like, reptilian foliage have lived here since the Jurassic. They became endangered due to logging but are now protected in a cluster of national reserves near Villarrica and Pucón. You walk in the freshness of nature from an unimaginably ancient time.

### Southern Lake District

**Day 6** BL Travel south to Puerto Varas on the shore of Lake Llanquihue. Temperatures are cooler and the climate wetter in this southern section of the Lake District, notable for its Valdivian rainforest. Stop on the way for lunch at Puerto Octay and to visit the German-influenced town of Frutillar.

We can try to book tickets for this evening at its busy lakeside concert hall, which opened in 2010 beside the lake with views across to the perfect cone of snow-capped Osorno volcano.

Stay 2 nights in Puerto Varas. It is a 30 minute taxi ride to Frutillar if you are spending your evening at a concert there.

Day 7 BL You visit the Valdivian forest of the Alerce Andina reserve. Stretch your legs as much as you wish on its forest trails, some beneath mighty *Fitzroya cupressoides* which can live over 3000 years. The reserve is home to rarely-seen pumas, tiny *pudu* (the planet's second smallest deer), and lesser grison or *quique*—a widespread mustelid. This is a good opportunity to look for endemic woodland birds. If birds are your thing (let us know) your guide might drive you to the Gulf of Reloncaví for coastal birds—and perhaps even Peale's dolphin too.

## Chiloé Island

Day 8 BL This morning you drive past Puerto Montt to take the ferry from Pargua across the narrow Chacao Channel to Chiloé Island where you stay for 4 nights.

The crossing takes just 40min. Pods of black and white Commerson's dolphin patrol the channel. You should see sea lion, and an array of sea birds—perhaps even the very rare Pincoya Storm-petrel.

On Chiloé you will experience its unique way of life, its vivid folklore and myths, its cuisine sourced from the sea, and its special architecture—notable in wooden churches and palafito houses.

Chiloe's unusual habitats, some very pristine, support a very special fauna, such as Darwin's fox, kodkod or *güiña* (a tiny spotted cat), the endangered Southern river otter and the rare marine otter. The birdlife is exceptional.

You stop at Caulín Bay and mud flats where locals harvest oysters and seaweed on the mudflat . If you see a Red Knot here it will have migrated from northern Canada.

You take a 30min boat ride around Punihuil Islet, home between October and March of the only known mixed colony of Humboldt and Magellanic penguins, and where the rare marine otter can be seen. Pygmy blue whales come together around Metalqui Island between December and March, and you could also join a 3-4h boat trip to see them at reasonable extra cost.

Tonight you stay in the north of the island.

**Day 9** B BL Today you explore by boat along the peaceful Chepu River, an unusual tidal river created in 1960 by an earthquake which sank the land by 2m and created a sunken forest. It is home to Southern river otter which is adapted to life in salt or freshwater.

Reaching the Pacific shore you walk along a remote, pristine beach—a world away from the world.

You travel across Chiloé, stopping to see some of its wooden churches, to arrive in Castro on the Gulf of Ancud where you stay the pight

Day 10 BLD The western and southern parts of Chiloé are well covered in pristine forests with a thick understory of native *quila* bamboo, ferns, mosses, lianas and epiphytes.

You visit the Tepuhueico reserve on the west coast where there are some beautiful walking trails and the best chance of seeing the endemic Darwin's fox and perhaps the diminutive kodkod. Amid Magellanic fuchsia and evergreen hazel there is an enchanting stand of *arrayan* myrtles, their twisting trunks papered with peeling bark of reddish gold rising to the sky—a cathedral in the forest. You stay the night at Tepuhueico's comfortable hotel.

Birdwatchers will be kept especially busy here.

Day 11 BL You are able to spend much of today with your naturalist guide exploring the wonderful Tepuhueico reserve. You return to Castro in the late afternoon for a final night on Chiloé.

# Santiago Day 12 B You are

transferred to Chiloé's airport for a flight to Santiago.

If you have more time, you could join an expedition cruise from Puerto Montt through the Gulf of Ancud to the Glacier San Rafael (p49), or fly to the far south of Patagonia to Torres del Paine or cruise through the Tierra del Fuego archipelago to Cape Horn (p48).



GEODYSSEY | CHILE T: 020 7281 7788 www.geodyssey.co.uk/chile









15 DAYS / 14 NIGHTS Suggested design for a tailor-made holiday

# Birds of the Centre and the South

A very comprehensive and tremendously enjoyable experience of the birds of these regions. Excellent value with a local guide in Central Chile, then self drive and d-i-y birding in Torres del Paine and Tierra del Fuego.

### Santiago

Day 1 You are met on arrival and taken to your hotel in Santiago where you stay for three nights. As part of your transfer from the airport your guide introduces you to the area around your hotel, restaurants and places of interest. Relax, or perhaps take a birding walk in Parque Forestal.

# Yerba Loca, Farellones and Batuco Wetlands

Day 2 BL You are collected from your hotel by an English speaking local naturalist guide with a specialism in bird watching for a day of birding at three sites outside Santiago: Yerba Loca Sanctuary, Farellones and Batuco Wetlands. Target species are Giant Hummingbird and White-sided Hillstar, Chilean Tinamou, Tapaculo, endemic Moustached Turca, Andean Condor, endemic Crag Chilia, California Quail, Spot-billed White-browed and Cinerous Ground Tyrant, Great-shrike Tyrant, Grey-hooded and Band-tailed Sierra Finch, Scale-throated Earthcreeper, Rufous-banded and Creamyrumped Miner, Burrowing Owl and Magellanic Horned Owl.

# Maipo Canyon and El Yeso Valley

Day 3 BL Today your bird guide takes you into the windy Cajón del Maipo canyon with rocky ridges studded with cacti and glacial springs, and then up to El Yeso Valley at 2500m for Torrent Duck and Diademed Sandpiper Plover. Other target species of the day include Chilean Mockingbird, Black-winged Ground Dove, Grey-flanked Cinclodes, Mountain Caracara, Red-backed Hawk, Mourning Sierra Finch, Grassland Yellowfinch, Yellow-rumped Siskin, Black-chested Buzzard Eagle, Grey-hooded Sierra Finch and second chances for Andean Condor, Magellanic Horned Owl, Crag Chilia and Moustached Turca.

# <u>Lake District: Vicente Pérez Rosales NP</u>

**Day 4** BL You are collected from your hotel this morning by a Spanish-speaking driver and taken to Santiago airport for your flight to Puerto Montt where you are met by a local English speaking naturalist guide who specialises in bird watching.

Your start your Lake District birding in the Vicente Pérez Rosales NP and end the day in Puerto Varas on the shore of Lake Llanquihue where you stay for two nights.

You mainly focus on the target species of the region's Valdivian forest. You should see Rufous-banded Miner, Des Mur's Wiretail, Chucao and Magellanic Tapaculo, Chilean Pigeon, White-throated Treerunner, Black-throated Tapaculo, Magellanic and Striped Woodpecker, Chilean Flicker and Slender-billed Parakeet

# Alerce Andino NP and Lahuen Ñadi

**Day 5** BL Your second day of birding in the temperate rainforest, this time in the beautiful Alerce Andino NP and Lahuen Ñadi Reserve where there are impressive stands of Fitzroya cypress which can live for thousands of years. Look for Black-throated Huet

Huet, Ochre-flanked Tapaculo, Patagonian Sierra-Finch, and second chances for species missed yesterday. You could also see Darwin's toad, colocolo opossum or monito del monte, hare and the bestavoided hog-nosed skunk or chinque.

# Caulín, Chacao, Puñihuil and pelagics

Day 6 BLD Taking the ferry to Chiloé Island at Chacao you travel to Caulín Bird Sanctuary and beyond to bird along the intertidal coast and wetlands of this north part of the island. You visit the penguin colony of Puñihuil and take a pelagic trip into the Pacific.

The day's targets are Hudsonian Godwit, Franklin's Gull, Pincoya Storm-Petrel (a new species), Ringed Kingfisher, Dark-bellied Cinclodes, Black-necked Swan, Speckled Teal, Chiloé Wigeon, Black Skimmer, Humboldt and Magellanic Penguin, Rock Shag, Imperial and Red-legged Cormorants, Black-browed and Salvin's Albatross, Pink footed Shearwater, and Wilson's Storm Petrel among others. You overnight on the island at a homestay in the Chepu area well-located for tomorrow's birding; your room has a private bathroom.

# Chepu River, Coluco, and wetlands

Day 7 BL You start the day with a boat trip along the curious tidal Chepu river whose valley was created by an earthquake in 1960 when the ground sank by two metres. Here there are White-tufted and Great Grebe, White-necked Heron, Red-gartered Coots, and Great, Snowy and Cattle Egret. You navigate to Laguna Coluco for Brown-hooded Gull, Red Shoveler and other ducks.

Your guide will help you choose which of three wetlands you should visit: Quilo or Pudeto on Chiloé on your way to the ferry, or Quenuir on the mainland after the crossing. Some of today's other sightings might be Thorn-tailed Rayadito, Tufted Tit-tyrant, Flightless Steamer Duck, Southern Crested Caracara, Seaside Cinclodes. and South American Tern.

Back on the mainland you are driven to Puerto Montt for your flight south to Punta Arenas, where you pick up your hire car at the airport for the short drive to your hotel in town.

# <u>Tierra del Fuego</u>

Day 8 B An early start to be in line at the ferry terminal for the car-ferry over the Strait of Magellan to Porvenir, a small fishing town on the main island of Tierra del Fuego, where you stay for one night. There are good places for independent birding close to town at Laguna Santa Maria and Laguna Verde.

# **King Penguins**

Day 9 B Taking the only road south out of town you drive to the King Penguin colony on the north shore of Bahia Inutil (see Day 8 of Wildlife of the Far South' on p44). Afterwards, you drive on, turning north to Cerro Sombrero and your hotel. The penguins are the day's big attraction, but on your journey you may pick up common birds of the 'cold steppe'.

# Puerto Natales

Day 10 B You cross the narrowest part of the Strait of Magellan to Punta Delgada by car ferry, still in Chile. There is no fixed timetable, the ferry waits until it has enough vehicles. Back on the mainland you drive west by the main roads across the grasslands of the Patagonian steppe and up to Puerto Natales—a drive of 4h if you don't stop. The roads are straight and open with light traffic so you should take breaks each hour to stay fresh: small lakes with flamingo, and rheas running across the steppe provide excuses. Arriving in Puerto Natales you check into your hotel with the rest of the day birding on the shore of the magnificent Last Hope Sound.

# Torres del Paine NP

Day 11 BD You have three days in Torres del Paine, amid spectacular scenery. Given plenty of notice we can arrange for you to be joined by a puma specialist guide for one of these days at extra cost. Driving into Torres de Paine NP at the western entrance at Rio Serrano you should stop at the Milodon Cave early on, and once in the park head up to the more forested, Lago Grey region, for most of today's birding. Later, make your way across to your hotel in the eastern section where you stay for two nights.

Day 12 BD Birding in Torres del Paine NP.

Day 13 B You could bird the whole day in the park or drive to an area of the Sierra Baguales along the Argentine border, for a hard chance of White-throated Caracara. End the day in Puerto Natales.

# **Humedal Tres Puentes, fly to Santiago**

Day 14 B Birding on the shore of Last Hope Sound, then drive back to Punta Arenas. Try to allow time to stop at Humedal Tres Puentes, just north of Punta Arenas, for Ruddy-headed Goose. Drop your

hire car at the airport and check-in for your flight back to Santiago. You are met on arrival and driven to a different section of the city for your final night.

Day 15 B Free to relax on your hotel's rooftop terrace or explore the local neighbourhood. At the appropriate time you are collected from the hotel and transferred back to the international airport for your flight home.



Chile ★ NATURAL CHILE







16 DAYS / 15 NIGHTS Suggested design for a tailor-made holiday

# The Birds of Chile

Top flight bird watching covering Chile from top to toe. Fully escorted with private specialist birding guides in every region. Busy days, long lists including key endemics, and a host of wonderful experiences.

### Santiago

Day 1 You are met on arrival and taken to your hotel in Santiago. As part of your transfer from the airport your guide introduces you to the area around your hotel, restaurants and places of interest. Relax, or perhaps take a birding walk in Parque Forestal.

### Arica

Day 2 BL You are picked up from your hotel for the flight to Arica, Chile's northernmost city, where you meet your local bird guide. Together you spend the afternoon exploring the Pacific shore, with excellent chances of Peruvian Booby, Willet, Guanay, Red-legged Cormorant, Inca Tern, Belcher and Grey Gull. Overnight in Arica.

# Lluta river and Putre

Day 3 BL Early birding at the mouth of the river Lluta close to Arica. This area is well known for its abundance of shorebirds and gulls and it is not unusual to spot some rarities. Later you explore the Lluta valley, going inland to look for the area's specialities.

In the afternoon you are driven up to the Aymara village of Putre at 3400m with some birding on the way. You should have excellent chances to see Peruvian Meadowlark, Chilean Woodstar, Oasis Hummingbird, Peruvian Sheartail, Slender-billed Finch and Tamarugo Conebill. You stay for 2 nights in Putre.

## <u>auca NP</u>

Day 4 BL A dawn-to-dusk day for altiplano endemics at 4000-4500m in the stunning landscapes and unique ecosystem of this World Biosphere Reserve, looking for Cordillera Canastero, Chilean Flamingo, Andean Flicker, Puna Ibis, Andean Negrito, Puna Plover, Black Siskin, Grey-breasted Seedsnipe, Andean Lapwing, Diademed Sandpiper-Plover and many others.

**Day 5** BL This morning you are driven to Arica to fly to Santiago, where you are met and driven to the coast for one night.

## Pelagic boat trip

Day 6 BL An early start for a pelagic trip from Quintero Bay 45min north of Valparaíso on a small boat for birders that sails out to the edge of the cold waters of the Humboldt Current to reach one of the world's finest pelagic birding locations. You have excellent chances of Salvin's and Black-browed Albatross, Pink-footed and Sooty Shearwater, Peruvian Diving-Petrel, White-chinned Petrel, and more. The boat takes up to 20 birders seated, with enough space for all to have clear views in every direction. There is an English speaking bird guide, chum for the birds, and coffee and snacks for the birders.

You return to Santiago for an evening flight to Puerto Montt in the Lake District and on by road to the lakeside town of Puerto Varas.

Rainforest endemics of Chile's Lake District

Day 7 BL This morning you meet your local bird guide for the next

three days and spend today between three reserves: Vicente Pérez Rosales, Alerce Andino and Lahuen Ñadi. Today should produce Rufous-banded Miner, Des Mur's Wiretail, Chucao, Magellanic and Black-throated Tapaculo, Magellanic and Striped Woodpecker, Chilean Flicker, White-throated Treerunner, Chilean Pigeon and Slender-billed Parakeet among others. Return to Puerto Varas.

### Chiloé Island

Day 8 BL Take a ferry crossing to Chiloé Island (perhaps a few times) for Pincoya Storm-Petrel (new, very range-restricted, species), Wilson's Storm Petrel, and Black-browed Albatross. On Chiloé, you visit Caulín Bird Sanctuary, and bird along the coast and in the northern wetlands, and visit the penguin colony at Puñihuil.

During the day you have excellent chances to see Hudsonian Godwit, Franklin's Gull, Ringed Kingfisher, Dark-bellied Cinclodes, Black-necked Swan, Speckled Teal, Chiloé Wigeon, Black Skimmer, Humboldt Penguin, Magellanic Penguin, Imperial and Red-legged Cormorants, Pink-footed Shearwater and Magellanic Diving-Petrel among others. Tonight you stay on Chiloé in the town of Ancud.

## Quenuir wetlands

Day 9 BL Head back to the mainland and take a boat into the coastal wetlands of Quenuir where you have excellent chances to see Snowy-crowned and Southamerican Tern, Red-backed Hawk, Cocoi Heron, Spectacled Tyrant, Wren-like Rushbird, Sedge Wren, Coscoroba Swan, White-faced Ibis and Ochre-flanked Tapaculo. You take an evening flight from Puerto Montt to Punta Arenas in southern Patagonia where you stay the night.

# Tierra del Fuego

Day 10 BL Meet your local bird guide who will be with you for the next five days and together cross the Strait of Magellan by ferry to Tierra del Fuego to explore the continent's last corner. Birding is coastal and moorland. Laguna de Los Cisnes has excellent chances for Southern-Giant Petrel, Southern Fulmar, Magellanic Diving-Petrel, Black-throated Finch, Austral Canastero, Rufous-chested Dotterel and others. Stay the night in the small town of Porvenir.

## <u>King Penguin</u>

Day 11 BL Start today visiting an area in the Baquedano Hills before continuing to Bahia Inutil for its colony of King Penguin. This is one of the world's more accessible places to see the second largest species of penguin up close. The site is in a well managed small reserve allowing you around 45min in the area. As well as the penguins, you can expect Magellanic Plover, Two-Banded Plover, Dolphin's Gull, King Cormorant and Southamerican Tern, among others. Overnight in Cerro Sombrero.

# Strait of Magellan and Last Hope Sound Day 12 BL You take the ferry back to the mainland via Punta

driven to Puerto Natales, birding as you go. En route and by the shore of Last Hope Sound your targets include Flying Steamer Duck, Crested Duck, Lesser Rhea, Chilean Flamingo, Coscoroba Swan, Common Miner, Black-chested Buzzard Eagle, and Southern Crested Caracara. Stay for two nights in Puerto Natales.

Delgado, at the narrowest part of the Strait of Magellan and are

# Torres del Paine

Day 13 BL Today you are driven into Torres del Paine NP with several areas to explore on the way. You have excellent chances to see Austral Pygmy Owl, Spectacled Duck, Silvery Grebe, White-tufted Grebe, South American Snipe, Torrent Duck, Patagonian Sierra Finch, Austral Parakeet, Yellow-bridled Finch, Grey-breasted Seedsnipe, Grey-bellied Shrike Tyrant, Patagonian Mockingbird and Cinnamon-bellied Ground Tyrant.

# **Humedal Tres Puentes**

Day 14 BL Early morning birding locally then a birding drive to the outskirts of Punta Arenas, where you visit Humedal Tres Puentes with high chances to spot endangered Ruddy-headed Goose among others. You are then driven to the airport to fly to Santiago, where you stay for two

nights.

Maipo Canyon and El Yeso Valley Day 15 BL A full day's birding with a local specialist in the Andes two hours south-east of Santiago. In the El Yeso valley you look for Mountain Caracara Crag Chilia, Moustached Turca, Chilean Mockingbird, Diademed Sandpiper Plover, Band-tailed Sierra Finch, Yellow-rumped Siskin, Mountain Parakeet, Grey-breasted Seedsnine, Scalethroated Earthcreeper. Creamy-rumped Miner and Andean Hillstar.

Day 16 B You have some free time today before your overnight flight back to the UK.









# Far South, Tierra del Fuego and Cape Horn

eep down at the tip of South America, the Chilean section of Tierra del Fuego extends west in great complexity. The main part of Tierra del Fuego connects with the mountains of the Cordillera Darwin, permanently iced, with slopes plunging deep into the sea in scores of fjords and bays, many bearing massive glaciers. Successions of mountainous islands to the west and south shelter long sea channels and create excellent conditions for adventurous expedition cruising in tolerably calm waters.

This is a world of extreme wildlife experiences, with the prospect of multitudes of seabirds, condors soaring from the mountains, seals and sealions, penguins, whales and dolphins in their seasons.

Cape Horn itself, a 'must-get-there' target for many world travellers.

Just two very experienced specialist cruise

lines sail this region.

**Australis** provides short cruises to Cape Horn from Punta Arenas in Chile and Ushuaia in Argentina. Their routes explore the fjords of Tierra del Fuego on either side of the Cordillera Darwin and along the Beagle Channel, extending right down to Cape Horn to land at the furthest point of the Americas if sea conditions permit.

glaciers (Calvo, El Brujo, Amalia and others) to the west of the Southern Ice Field, sailing north via the Sarmiento Channel. Cruises embark at Puerto Natales and so connect neatly with a visit to Torres del Paine.

With both you see the raw nature of these places from the comfort of ships designed and equipped for these waters, with comfortable en-suite cabins, good food, and spacious observation decks. You set off from your mother ship in small boats for historic sites

from the time of Darwin or the early explorers, to see penguin rookeries, to walk beside glaciers or view them from the water as they calve icebergs into the ocean.

These short, well-priced cruises can be a good alternative to the major undertaking of a cruise to Antarctica.

Visit our website to find out more and contact our specialists for the details of sailings and special offers currently available.



well-liked. Her tiered decks give good outdoor space, and there are two comfortable bar lounges and an ample dining room with panoramic views. Her 3 night cruises venture north from Puerto Natales, combining very well with Torres del Paine to explore spectacular very little visited areas including up to 15 glaciers and with plenty of outdoor and onshore experiences up to soft-hiking grade. See 'Lakes and Fjords' opposite.

# Lake District, Chiloé & Aysén

he stunning Andean lakes of the Chilean Lake District give gorgeous views below snow-capped volcanoes plus the thrill of crossing through the Andes themselves on the special lake-hopping route to Bariloche in Argentina-see 'Lakes and Fjords' on this page and 'Andean Circle' on

Puerto Montt, tucked beside a sheltered bay connects by road with the Lake District and its port serves the remote Aysén region.

Sailing from Puerto Montt with Skorpios, you cruise sheltered wide waters beside Chiloé Island through scattered archipelagos to Moraleda Channel and into the hidden world of Aysén.

This is a realm of low mountains swathed in deep forest, rugged 2000m peaks swathed in snow, romantic views into mysterious fjords and a web of sea channels in an impossibly complex maze of wild islands.

waters are rich in marine life, feeding grounds for seabirds in huge numbers, penguins, sealions, and rare sea otters. Whales and dolphins visit.

05 Skorpios III in Calvo Fjor 06 Mountain-top view across Lake Nahuel Huapi, Argentin

The whole region is given over entirely to nature, apart from a very few isolated fishing villages, where hardy seafaring families make their living from a rich harvest of fish and lobster. A very long way inland the Carretera Austral winds a very spectacular route south, but here the isolation is complete: the sea is the only way in or out.

The Moraleda Channel comes to an end before a narrow fjord leads into a lagoon below the magnificent Glacier San Rafael, fed by the Northern Patagonia Ice Field and Mt San Valentín (4058m). The glacier's broad snout calves jagged icebergs into the lagoon, locked away from the world.

Skorpios II is a tough, comfortable expedition vessel with plenty of space on board. Cabins are practical and comfortable, with en suite bathrooms. The restaurant is good, and there are very good observation decks. She makes 5 night cruises from Puerto Montt along Chiloé and into Aysén through to the remote Glacier San Rafael, with at least one expedition each day ashore or in small boats. Popular with Chileans. If you are considering a trip into the Lake District or Chiloé this is a superb experience to add. See 'Lakes and Fjords' opposite. P130 L229 K12 C34



# Lakes and Fjords

Explore areas unreachable by road. Cross the Andes by boat from Argentina into Chile's Lake District and cruise Patagonia's fjords: sheltered, comfortable and awesome.

# <u>Buenos Aire</u>s

Day 1 Fly to Buenos Aires in Argentina for a three night stay.

Day 2 B Your local guide takes you for an introductory tour of the city, with the afternoon free to explore by yourself.

Day 3 B Free in Buenos Aires.

# **Argentine Lake District**

Day 4 B Fly to Bariloche in the Argentine Lake District. Your hotel is set by the shore of Lake Nahuel Huapi.

Day 5 B Your guide in this region takes you on the stunning 'Seven Lakes' road to San Martín de los Andes. Return to Bariloche late.

Day 6 B Catch the chair lift (not Mondays) to a mountain top (1050m) with stunning views across Lake Nahuel Huapi, then join a boat across the lake to Victoria Island and Bosque de Arrayanes to walk in myrtle woods.

# Lake Crossing to Chile

Day 7 B By special bus to Puerto Pañuelo to board a catamaran across Lake Nahuel Huapi to the dock at Puerto Blest where a bus is waiting to drive you the few kilometres to Puerto Alegre on Lake Frías. Another boat is waiting to take you across the lake, with vivid emerald water against a backdrop of huge volcanoes. Dock and take the waiting bus over the border into Chile and stop for lunch at Peulla, an eco-village in stunning countryside. Continue and board your third boat to cross the beautiful Lake Todos los Santos below snow-capped Osorno and Tronador volcanoes. Disembark at Petrohué, pause at the beautiful Petrohué Falls, and continue by bus skirting Lake Llanguihue to Puerto Varas. Arrive, all being well, in time for dinner. We loved this trip—and so will you!

# Chilean Lakes and Chiloé

Day 8 B Your local guide collects you for a morning's tour in the area, including a visit to Frutillar. The afternoon is free.

Day 9 BL Your guide takes you by ferry to Chiloé Island, where you visit Dalcahue, Castro, Gamboa, and the church at Nercón, one of the finest of the many wooden churches that dot the island.

# Southern Patagonia cruise

Day 10 BD Either take a Skorpios cruise from Puerto Montt to the remote Glacier San Rafael (a very good option) or, as suggested here, fly south to Punta Arenas and overnight in Puerto Natales.

Day 11 BLD Join a bus tour in Torres del Paine NP before later boarding your Skorpios cruise in channels and fjords below the Southern Ice Field. Up to fifteen glaciers are visited or seen.

Day 12-13 BLD Aboard your cruise.

Day 14 B Disembark at Puerto Natales after breakfast, then by bus to Punta Arenas. Fly to Santiago to stay at a hotel in the city.

Day 15 B A morning's private tour with a local guide to introduce you to Santiago. The afternoon is free to explore by yourself.

Day 16 B Morning free, before you are taken to the airport for your overnight flight back to the UK.

Just beyond the shelter of the islands lies

Stella Australis and Ventus Australis, her closely similar

new sister ship, each accommodate up to 210 quests

in their 100 very comfortable cabins. All cabins have a

simple clean design and are available in twin or double

equipped en suite bathroom. The ships have plenty of

communal lounges with large windows to enjoy the

views whilst cruising. There is also a Sky Lounge where

as the glaciology, ethnology and wildlife of the region.

The two ships sail between Punta Arenas and Ushuaia

on 3 and 4 night cruises through the fiords and channels

atagonia Explorer' on page 30 features these cruises.

Tierra del Fuego and the Cape Horn archipelago.

guests can get more involved with lectures on topics such

bed configuration, each with window and a well-

**Skorpios** explores the dramatic fjords and

Chilean built in 1995, remodelled in 2012. Tough, comfortable and





ntarctica is one of the last remaining wildernesses on Earth. It offers a **L** powerful sense of isolation and wonder in the immense space of sea that mirrors sky and ice and mountains, and a deep sense of oneness with a natural world set apart from man. A continent that belongs to no-one, with an awe-inspiring beauty and incredible 'Frozen Planet' wildlife experiences that make a visit here, designed with care, a traveller's necessity. Antarctica reflects the stuff of legendary expeditions and heroic explorers, and a frontier for scientific research that is vital for our understanding of the planet. Guidelines under the Antarctic Treaty aim to encourage visitor access and limit its impact. Controls cover routes that approved ships can sail in these waters, where visitors can land, and guidelines to minimise disturbance to wildlife.

# THE ANTARCTIC PENINSULA

The spectacular, mountainous arm of land that reaches out towards the tip of South America from the vast Antarctic continent is a pristine wilderness of snow, ice, mountains, and sea. This is the richest part of the Antarctic continent for magnificent landscapes and by far the best region for wildlife, especially for penguins, seals, whales, and seabirds.

The strip of land that forms the Antarctic Peninsula is very narrow—in parts as little as 12 kilometres across. It is extremely rugged and mountainous (its steep peaks are geologically related to the Andes) with stunning glaciers that flow into the seas along the peninsula's intricate coast of bays, islands and channels—perfect for expedition cruising in an ice-strengthened polar ship.

A very limited number of expedition cruise ships provide opportunities to explore this 'world at the end of the world' You will experience periods of crystal clear beauty and serene calm, of threatening skies and blasts of snow, and long polar days.

When you cruise along the Antarctic Peninsula, you can normally expect at least two landings per day at the sites carefully selected by the treaty bodies. See our website for descriptions of the landing sites.

# SOUTH SHETLAND ISLANDS

The South Shetlands are the first land you meet as you approach the Antarctic Peninsula.

King George Island is the largest and is home to several research stations. At Deception Island ships may sometimes take a narrow passage into the flooded caldera of an extinct volcano.

The Shetlands' wildlife and dramatic scenery are their major attractions. Vast penguin rookeries and beaches ruled by elephant seals make every day unforgettable.

# **SOUTH ORKNEY ISLANDS**

The windy mountainous South Orkney Islands sit alone in the middle of one of the roughest oceans in the world. The few cruises that brave the seas come upon a dramatic polar landscape.

# WEDDELL SEA

Magnificent tabular icebergs float into the Weddell from ice shelves attached to the Antarctic Peninsula and pack ice stretches to the horizon.

Shackleton's 'Endurance' was trapped in the ice here in 1915. The story of the men's survival is one of the greatest in polar exploration.

# FALKLAND ISLANDS & SOUTH GEORGIA

Some cruises spend time in the Falklands, or there are flights from Chile or Brize Norton.

South Georgia's intense wildlife experiences, with elephant seals and huge colonies of King Penguins, are only accessible by ship. Many of the ships that sail to Antarctica offer some special cruises that visit South Georgia too.

Our website has full coverage of travel opportunities to both.





# Choosing an Antarctic cruise

Polar cruising is hugely rewarding but very expensive. It's best to call us at an early stage to talk things through. Ships and voyages change each season-check our website for the latest updates.

longer if you can.

# When to go

The main season for expedition cruise voyages to Antarctica ranges from October to April-sometimes a little earlier, sometimes a little later.

It is generally agreed that the best months to take an Antarctic cruise are November to February. Prices tend to be higher in these months.

# Where to go

The most interesting and accessible part of Antarctica is the Antarctic Peninsula. Almost all tourist visits to Antarctica go here, almost all are 'expedition cruises' with guests setting out from the ship for shore landings and other activities on and around the Peninsula and its many

Ships offer different voyages at different times of year. At the start of the Antarctic season some are sailing down from the Arctic and offer cruises from Peru or Brazil as they journey south. Cruises that include the Falklands

# Visitor sites

A system of visitor sites supports the goals of encouraging visitor access and limiting impact. Detailed guidance is given for each site and voyages are carefully planned and coordinated so that ships do not coincide.

There are a hundred sites around the Antarctic Peninsula alone, from sailing channels to landing sites, and research stations to glaciers. Ships pick the visitor sites they plan to visit on their voyages to cover the range of experiences they aim to offer.

Choosing which sites most interest you, and working out which ships visit them, is a daunting task.

Your best solution is to call us (sorry, we keep saying this). We can talk through what you are looking for and the choices that might work best for you. We provide a lot

# Choosing a ship

have some important implications for your trip. Large boats are generally more comfortable to sail in. Sheer size, especially length, helps to reduce the movement of any ship. Some boats have advanced stabilisation systems which help in heavy seas. Generally (but not always) the larger the boat the more passengers

There are good arguments in favour of boats that carry fewer passengers. There are tight restrictions about which ships can put passengers ashore and where, and how many passengers can be ashore at the same time.

Some ships carry fewer passengers than would be normal for their size in order that they can visit a greater range of Antarctic visitor sites

At any site in Antarctica only 100 passengers at most can go ashore at any time. So boats that carry over 100 passengers must operate a shift system. This can greatly slow the whole process, and it will usually mean that each passenger spends less time ashore. They will generally arrange for the other passengers to be doing something else meanwhile, such as a zodiac cruise or kayaking, so the time is by no means wasted.

Most ships depart from Ushuaia in Argentina. Some sail from Punta Arenas in Chile

An obvious influence on sailing from South America to Antarctica is the ocean in between-the Drake Passage. This is a fickle piece of water. It is sometimes almost flat calm, and sometimes very rough indeed. Ships allow two It makes sense to take the opportunity to visit other parts

The shortest cruises are 10 nights which gives a good

amount of time in Antarctica. It is well worth spending

of Chile or Argentina, especially if you choose one of the shorter cruises. Our specialists can help.

or South Georgia also tend to be early in the season when conditions close to the Antarctica Peninsula can be

Most voyages to the Peninsula will also visit the South Shetland Islands, not just because they are en route, but also because their slightly milder conditions encourage a wide variety of wildlife in large numbers.

After the height of the Antarctic summer when the ice has receded there are longer cruises that sail further south along the Antarctic Peninsula, or into the Weddell Sea.

of information on our website. Check our blogs for news and features, and sign up to our newsletter for the latest

An obvious word of caution, though. Safety comes first. Weather, ice conditions, and other nautical risks can, and do, intervene to upset ships' carefully planned voyages. Great efforts are made, and coordination continues at sea. If one ship cannot sail an important part of a planned voyage, others will vary their route in its favour so that everyone gets as fair a share as can reasonably be achieved. This can mean disappointment if you chose a voyage because of a particular site it planned to visit, for example, even though there was nothing preventing your ship from going there.

### The size of the expedition cruise ship you choose will A few sites are restricted to just 40 or 50 visitors, and some historic expedition huts etc can only cope with a

handful of visitors at once. There are limits on the amount of time that visitors can be ashore at many sites (usually up to 3 hours), and there are places where more than one site can be accessed while the ship waits. It is complicated, which is why a little expert advice can make a big difference.

If you are after a good general experience of Antarctica then rest assured that captains are skilled at managing the different factors for their size of ship so that their guests have a good experience and the treaty guidelines are properly followed. If you have particular interests, to see special wildlife, go ashore at a specific place, or experience a special activity such as camping for a night on the snow then only some ships or some voyages will

Not everyone is as fit as they were. Jumping in and out of a zodiac on to a windswept beach might be a challenge. In that case, you would be best in a larger boat that puts less emphasis on going ashore, but offers plenty of aweinspiring sights and experiences from the ship itself.

# days each way for this, but it usually takes a day and a half. You could choose to fly down to join your boat on the Peninsula itself but this is only possible from December to February, it is expensive, and only available for a few



Ocean Nova specialises in fly-in cruises, from Punta Arenas in Chile to join the ship at King George Island off the Antarctic Peninsula, saving time and the unpredictable seas of the Drake Passage. Comfortable modern expedition vessel, ice-strengthened hull. Built in Denmark in 1992, she was fully refurbished in 2006 with upgrades and improvements each year. She carries up to 72 passengers in her 37 cabins (which include some singles and triples), all are outside cabins with picture windows, en suite, and individual heating control. She has a good observation lounge and bar on the top deck, which give onto an open observation deck. She has 46 staff and crew, and 7 zodiacs.



# Ortelius and Plancius

Sister-ships Ortelius and Plancius have a special goal to get you off the ship and into Antarctica as much as possible. Sea routes are short and direct, for maximum time ashore. Activities are tailored to a range of experience and fitness, with special 'base camp' voyages focussed on camping, snowshoeing, kayaking, scuba diving, glacier traverses and mountaineering and much more. Wildlife encounters are an important element also. The ships are run by a Dutch company with strong UK connections. Guests are independent-minded travellers from around the world. Both ships carry up to 116 quests in comfortable practical cabins, with plenty of open-deck space. P116 L298 K10 C52



Newly refurbished, Ocean Endeavour is a well-appointed polar expedition ship with ice-strengthened hull and advanced equipment. She has a wide choice of cabin categories, large common areas, a sundeck and observation area. Her style is contemporary with a focus on light, space and wellness. Interiors are bright and spacious, cuisine is fresh and healthy. Features include a VOYA spa, saunas, salt water pool, gym, yoga and stretching classes, and there is a juice and smoothie bar. She offers polar photography and 'scientists in residence' programmes, and a wide range of adventure activities. P199 I 449 K15 C124

# **Expedition ships**



Ushuaia is a well-run very practical small polar expedition ship, sailing with up to 88 passengers in her 46 cabins, with some singles and triples. Her voyages include some to the Falklands and South Georgia in the early part of the season, then focussing on the Antarctic Peninsula, with some venturing to the Weddell Sea.

Originally built for the US oceanographic service, Ushuaia is icestrengthened and rugged. Her full-sized dining room and observation lounge are all on the main deck, with direct access to open deck. She has a very experienced crew, an enviable track record, and is well liked by those who sail with her. P88 L278 K12 C38



SMALL/MID-SIZE Hebridean Sky underwent a ten million dollar refit in 2016, adding a host of new amenities as well as state of the art stabilisation, fuel efficiency, and upgraded communications to become one of the safest and most comfortable ships in her class. Like her sister 'Island Sky' she is an all-suite ship, all with exterior views, queen or twin beds, convertible sofa and side chair, and independent heating controls. She has a panoramic top deck observation platform. Her programmes are

designed for first-time and returning visitors with plenty to do and watch inside (including live entertainment) and ashore.



Akademik loffe and Akademik Sergey Vavilov SMALL Sister-ships with very minor differences, they were built in Finland for

Russian naval research. Both are unusually long and quiet at sea. They are operated with very high staff:crew ratios. The emphasis is on the Antarctic experience, wildlife and learning: guides typically include specialists in whales, birds, geology, history. Some voyages are joined by special guests, such as recognised artists and photographers. Some voyages extend beyond the Antarctic Circle. Their unusual length helps provide an onboard experience that is stable with lots of deck space. Cabins are a good size, the suites are spacious. There is a sauna with plunge pool.

# loffe P96 L384 K14 C65 Vavilov P92 L384 K14 C65



MID-SIZE An intimate active cruising experience for up to 134 passengers in a ship built for adventure, focused on safety, with speed, stability and comfort to the fore. G Expedition has large common areas and observation decks with wide views, the dining room is completely casual and with unreserved seating and gives directly to deck space. Cabins are spacious with en suite facilities and ocean facing windows or portholes, in a range of price points and from gueen beds to bunks. The ship's mud room, where you don waterproofs before zodiac trips or kayaking, is heated and close by the sauna for your return.



Island Sky is an all-suite luxury expedition ship with 'touches of elegance throughout'. Comfort and service standards are high, with luxury suites on 5 decks, including a Penthouse top deck where there is a general observation area on the fore deck. There is a small outside deck aft on the Verandah deck, and all round deck access on the Promenade deck

She sails European waters over the summer, arriving in the Antarctic in November. Her Antarctic schedule includes some fly-ins direct from Punta Arenas to King George Island, saving time and the unpredictable seas of the Drake Passage. P108 L297 K12 C70



**Ocean Diamond** 

Ocean Diamond is a modern, stable, fast, comfortable super-yacht. She is one of the larger small expedition ships, with up to 189 passengers. She has two stabilisers, ice-strengthened hull, and several eco-friendly features. Her speed saves up to 12 hours on the Drake crossing, giving more time to enjoy Antarctica. She is one of the most comfortable at sea, and offers 101 elegant cabins and suites, all with exterior views.

She has a panoramic observation lounge, club lounge, spacious restaurant, and on-board features such as photography advisers. Her P134 L344 K17 C82 voyages offer numerous expedition options. P189 L407 K16 C144



Very classy ship with the latest stabilisation engineering, spacious outer decks that give 360 views. A saltwater plunge pool, relaxation deck, and hot water jacuzzi are located aft of a wellness centre (massage, sauna, steam) and gym. There is a theatre style presentation room, observation lounges and bars forward and aft, multimedia room and mobile lab. Dining room and informal bistro lounge that has immediate access to an upper outer deck. Shore landings take less than 100 quests at any given time, including zodiac cruising, overnight camping, photography. 4 sea P146 L403 K14 kayaking guides. 1AS ice class.

# Worth a mention

Magellan Explorer ligh-spec ship custom built for Antarctic air-cruises, 2hr flight from Punta P69 L298 K14 C60 Arenas to Antarctica. In service from late 2019. SMALL/MID-SIZE Silver Explorer Silver Cloud Expedition's smaller older sister, tough and rugged on the

outside, high levels of comfort and service inside. P144 L354 K14 C113 Silver Cloud Expedition Large spacious comfortable, just 200 quests in Antarctica, all-suite cabins,

**National Geographic Orion** 

Small-mid size ship with a comfortable, casual style, most popular with National Geographic's readership of US travellers. P102 L337 K15 C85 National Geographic Explorer

Upper range mid-size sister to NG Orion. Similar US clientele. P148 L367

A large expedition ship normally sailing with 318 passengers, but with 5 dining options, indoor pool, high crew ratio P200 L514 K18 C208 just 200 in Antarctica. Good comfort at good prices. P200 L374 K13

# hip size

T: 020 7281 7788

MID-SIZE

# Small ships (fewer than 100 passengers)

Small ships offer the most intense experience of Antarctica. These are 'Category 1' ships allowed to visit any of the permitted sites. They can put all their passengers ashore at any one time at almost all sites, so everyone can have the most time there and go further and do more on each shore visit. Some are comparatively long and so combine the best of both worlds: the stability and space that comes with physical size, and the onshore experience of a smaller number of passengers.

Small/Mid-size ships (101-120 guests)

These can land passengers at almost any site. At sites limited

www.geodyssey.co.uk/antarctica

to 100 they typically offer alternatives so that all wishing to go ashore can do so.

# Mid-size ships (121-200 guests)

Can land passengers at any visitor site. At sites limited to 100 will usually operate a rationing system or shifts.

# Large ships (201-500 guests)

At some sites cannot land any passengers at all. At others will operate a shift system if numbers are limited. These limitations do impact guests' on-shore experience, although there may be compensations in onboard comfort and facilities.

53

GEODYSSEY | ANTARCTICA

T: 020 7281 7788

www.geodyssey.co.uk/antarctica GEODYSSEY | ANTARCTICA



# When to visit Chile

Chile's extreme length produces a wide range of climates. As a rule of thumb northern and central Chile can be visited at any time of year, while the Lake District and Patagonia are best between October and April.

 Atacama and the north Atacama Desert, Lauca NP, Arica, El Norte Chico Atacama is one of the world's driest regions and can be visited year round. Temperatures do not vary much by month, but there is a large daily range of hot days and cold nights. In Lauca winter (May-Sep) brings least rain, with more in summer (Dec-Feb).

2 Santiago and Central Chile Santiago, Valparaíso, Central Valley Santiago and the Central Valleys have a Mediterranean climate and can be visited year round. In summer months (Dec-Feb) highs of 30°C are usual. Into autumn (Mar-Apr) the wine region enjoys its harvest period with festivals and celebrations of the grape.

Lake District, Chiloé, Aysén, Carretera Austral The mild climate of the Lake District is best in their warmer drier summer months (Oct-Apr). Local holidays from Christmas to February can be busy in peak locations. Early summer (Oct-Nov), and late summer (Mar-Apr) offer good weather and few visitors.

4 The Far South Torres del Paine, Punta Arenas, Tierra del Fuego Archipelago The Chilean spring takes hold in October. Summer arrives in December, January and early February are considered the peak months of summer. Local holidays from Christmas to February bring the most visitors. In spring (Oct-Nov) and autumn (Mar-Apr) the trails are quieter, lodge prices are lower, and though temperatures can be cooler, the chance of strong winds is lower.

Easter Island enjoys a temperate climate all year. Summer months are a little busier, peaking with the Tapati festival in February.

6 Antarctica

The main season for Antarctica is from October to April, with peak months from November to February.

Trip Calendar		summer			aut	umn		winter		spring			
•	page	ı	F	М	Α	М	J	ı	Α	S	0	N	D
North to South	29	11	11	11	<b>✓</b>	<b>√</b>		•		<b>√</b>	<b>//</b>	11	<b>//</b>
Patagonia Explorer	30	$\checkmark\checkmark$	$\checkmark\checkmark$	<b>√</b>		×	×	×	×	✓	$\checkmark\checkmark$	$\checkmark\checkmark$	$\checkmark\checkmark$
Atacama, Patagonia, Easter Is & Uyuni	30	$\checkmark\checkmark$	$\checkmark\checkmark$	$\checkmark\checkmark$	✓	$\checkmark$				✓	$\checkmark\checkmark$	$\checkmark\checkmark$	$\checkmark\checkmark$
Coast to Coast across Argentina & Chile	32	$\checkmark\checkmark$	$\checkmark\checkmark$	$\checkmark\checkmark$	✓	✓	✓	✓	✓	$\checkmark$	$\checkmark\checkmark$	$\checkmark\checkmark$	$\checkmark\checkmark$
Andean Circle	33	$\checkmark\checkmark$	$\checkmark\checkmark$	$\checkmark\checkmark$	$\checkmark$	$\checkmark$				$\checkmark$	$\checkmark\checkmark$	$\checkmark\checkmark$	$\checkmark\checkmark$
Deserts, Stars and Cultures	34	$\checkmark\checkmark$	$\checkmark\checkmark$	$\checkmark\checkmark$	✓	$\checkmark$	✓	✓	✓	✓	$\checkmark\checkmark$	$\checkmark\checkmark$	$\checkmark\checkmark$
Heartlands and Atacama	34	✓	$\checkmark$	$\checkmark\checkmark$	✓								
Traditions, Food & Wine	35	$\checkmark\checkmark$	$\checkmark\checkmark$	$\checkmark\checkmark$	<b>√</b>	✓	<b>√</b>	✓	<b>√</b>	✓	$\checkmark\checkmark$	$\checkmark\checkmark$	$\checkmark\checkmark$
Wine Route of Chile	35	$\checkmark\checkmark$	$\checkmark\checkmark$	$\checkmark\checkmark$	$\checkmark\checkmark$	✓	✓	✓	✓	✓	$\checkmark\checkmark$	$\checkmark\checkmark$	$\checkmark\checkmark$
Chile, Bolivia and Peru	36	$\checkmark$	$\checkmark$	$\checkmark\checkmark$	$\checkmark$	$\checkmark$							
On the Road in Lake District & Patagonia	38	$\checkmark\checkmark$	$\checkmark\checkmark$	$\checkmark\checkmark$	$\checkmark$	•	•	•	•	$\checkmark$	$\checkmark\checkmark$	$\checkmark\checkmark$	$\checkmark\checkmark$
Driving the Carretera Austral	39	$\checkmark\checkmark$	$\checkmark\checkmark$	$\checkmark\checkmark$	$\checkmark$	•	×	×	•	$\checkmark$	$\checkmark\checkmark$	$\checkmark\checkmark$	$\checkmark\checkmark$
Multi-active Chilean Lakes & Patagonia	40	$\checkmark\checkmark$	$\checkmark\checkmark$	$\checkmark\checkmark$	$\checkmark$	•	•	•	•	$\checkmark$	$\checkmark\checkmark$	$\checkmark\checkmark$	$\checkmark\checkmark$
Day Walks in Southern Patagonia	41	$\checkmark\checkmark$	$\checkmark\checkmark$	$\checkmark\checkmark$	$\checkmark$	•	•	•	•	$\checkmark$	$\checkmark\checkmark$	$\checkmark\checkmark$	$\checkmark\checkmark$
Torres del Paine 'W' Trek	41	$\checkmark\checkmark$	$\checkmark\checkmark$	$\checkmark\checkmark$	$\checkmark$	•	×	×	•	$\checkmark$	$\checkmark\checkmark$	$\checkmark\checkmark$	$\checkmark\checkmark$
Los Dientes de Navarino	41	$\checkmark\checkmark$	$\checkmark\checkmark$	$\checkmark\checkmark$	$\checkmark$	•	×	×	×	×	•	$\checkmark$	$\checkmark\checkmark$
Chilean Expedition Lodges	43	$\checkmark\checkmark$	$\checkmark\checkmark$	$\checkmark\checkmark$	$\checkmark$	$\checkmark$				$\checkmark$	$\checkmark\checkmark$	$\checkmark\checkmark$	$\checkmark\checkmark$
Wildlife of the Far South	44	$\checkmark\checkmark$	$\checkmark\checkmark$	$\checkmark\checkmark$	$\checkmark$	•		•		$\checkmark$	$\checkmark\checkmark$	$\checkmark\checkmark$	$\checkmark\checkmark$
Life in Chile	45	$\checkmark\checkmark$	$\checkmark\checkmark$	$\checkmark\checkmark$	$\checkmark$	$\checkmark$	•	•	•	$\checkmark$	$\checkmark\checkmark$	$\checkmark\checkmark$	$\checkmark\checkmark$
Birds of the Centre and the South	46	$\checkmark\checkmark$	$\checkmark\checkmark$	$\checkmark\checkmark$	$\checkmark$	•		•		$\checkmark$	$\checkmark\checkmark$	$\checkmark\checkmark$	$\checkmark\checkmark$
The Birds of Chile	47	$\checkmark\checkmark$	$\checkmark\checkmark$	$\checkmark\checkmark$	$\checkmark$	•	•	•	•	$\checkmark$	$\checkmark\checkmark$	$\checkmark\checkmark$	$\checkmark\checkmark$
Lakes and Fjords	49	$\checkmark\checkmark$	$\checkmark\checkmark$	$\checkmark\checkmark$	$\checkmark$	$\checkmark$	•	•	•	$\checkmark$	$\checkmark\checkmark$	$\checkmark\checkmark$	$\checkmark\checkmark$
Fjord and lake cruises	48	$\checkmark\checkmark$	$\checkmark\checkmark$	$\checkmark\checkmark$	✓	✓	•	•	•	$\checkmark$	$\checkmark\checkmark$	$\checkmark\checkmark$	$\checkmark\checkmark$
Antarctic expedition cruises	51	$\checkmark\checkmark$	$\checkmark\checkmark$	$\checkmark\checkmark$	•	×	×	×	×	•	$\checkmark\checkmark$	$\checkmark\checkmark$	$\checkmark\checkmark$
✓ best months	good r	month:	s	not	recon	nmend	ed	x I	not pos	sible			

# Guides, tours and travel

# Private guide and driver

A first rate English speaking guide and a driver with a good quality vehicle is the most comfortable way to experience Chile. A good guide hugely enhances the enjoyment and experience of a trip, unlocking the stories behind the sights. Having your own driver helps make best use of your time, with the flexibility to reach special locations and to adjust as you go along

# Shared touring

In some key places in Chile we have found good local guided tours that we can book you on to-an efficient and cost effective option. The tours are for full days or half days, are nicely personal, run to very good standards, and conducted in English, sometimes with a second language.

Expedition lodges (p42-43) offer a menu of excursions to choose from each day, generally in small groups with fellow

# Selfdrive

for each tour detailed location-by-location climate information is shown on our website

Selfdrive is an increasingly popular option for confident adaptable drivers and in some regions, especially the Lake District and southern Patagonia. See our selfdrive trips on p38-39, and p46

## Domestic flights

Flying is the most efficient way to travel between Chile's regions. The network spans Chile entire length, with Santiago at the hub. Flights between north and south, and sometimes within regions, may involve a change of plane in the capital.

# Express bus

Chile's network of long distance buses is efficient and the buses are comfortable. Distances are huge, so journey times can be very long. Our 'Deserts, Stars and Cultures' trip on page jumping 34 uses public buses in the north, where flying would mean going all the way back to Santiago to change planes.

Paine NP Back cover

Last Hope

and child (Eric

Faster Island

he copyright of all written material maps designs and layouts in this brochure is held by Geodyssey Ltd. The copyright in photograph is either held by Geodyssey Ltd or retained by the photographer. No part of this brochure may be reproduced, stored, introduced to a retrieval system, or transmitted in any form without the prior written permission of the copyright holder.

Chile ★ MAKING YOUR BOOKING

# Travelling with Geodyssey

### We know Chile

Geodyssey's in-depth knowledge of our destinations is legendary. Our Chile specialists have lived in Chile or travelled the length and breadth of the country or both. We return often to research new ideas, check hotels, meet guides and test routes.

Our knowledge is kept up-to-date by working with our destinations every day by frequent contact with our local partners, and by the feedback our clients send us when they get

All that knowledge is put to use when we are designing trips to work really well for each individual customer with their different ideas, tastes and budgets. That's what we enjoy best of all. Our experts are a helpful bunch, so when you are ready just give them a call and talk things through.

# You can do anything

Because we know a lot about Chile we offer lots and lots of choice. Whether it's a relaxing break you are after, a see-it-all touring holiday, something with a wildlife focus, expert bird watching, activities from day walks to serious trekking, and more. So if you have something special or unusual in mind, there's a very good chance that we already have experience of designing something similar and we have quite probably done it ourselves. Go on, try us.

# Keeping things on track

When we make the arrangements for your trip we are constantly checking to head off anything that might go wrong while you are travelling.

Even so, once you are away enjoying yourself, something unexpected might crop up, something might go awry, or there might be some emergency at home you need to deal with. It's reassuring to know that you have a network of helpful, knowledgeable and resourceful people locally and back in the UK

We're just a phone call, text or email away when you are planning your trip, preparing to leave, at the airport, or in Chile.

# We are trusted by demanding clients

We've been planning trips to Latin America for our clients every day of every week for over twenty-five years. They are a great bunch of people: school teachers, doctors, cabinet ministers, business people, retirees, honeymooners, young professionals in couples and groups, birdwatchers, walkers, wildlife photographers, and many more. They are all demanding in their different ways. At the end of their trip our customers award us very high ratings. 98% rate our specialists as 'Excellent'. So we must be getting things

# Making your booking

Prices for all our trips are published online. Just follow the link for each holiday, or visit www.geodyssey.co.uk/chile. They are also in the insert included with this brochure.

It is very easy and straightforward to make a booking with us, and there is no commitment until you are ready to go ahead. To start the process, just call us or send us an email. We will talk through your ideas with you and answer any questions you have.

There are several flight options for getting to Chile. You can book your flights independently or through us.

If you are in a rush to book your trip, that's fine. If you prefer to take your time, that's good too.

- Booking your holiday 'off-the-peg' If you like one of our suggested ideas for a tailor-made holiday (or an Active or Natural Chile trip) just as it is in this brochure, we will send you a more detailed description of the trip and the hotels etc, and answer any questions you may have before you book.
- Booking a tailor-made holiday We can design a trip just for you. A good way to start is to pick ideas from the designs in this brochure. Choose from the 'tailor-made' section, or any other. Then call us with your choices and questions. When you are ready we will prepare a full written proposal, which we can modify as often as needed to create your perfect trip. With our tailor-made service you are making sure that

you get the most from your valuable holiday time and

■ Booking an expedition cruise It is important to call our specialists early in your planning. Ships change, voyages fill up, special offers appear, and each boat operator has its own way of doing things. We can help you choose the ship that suits you best and tailor a complete trip in Chile or Argentina to fit your voyage.

When you are ready, sign the booking form that we will have sent you and return it to us with your payment (just a deposit if booking well in advance, or full payment closer to departure). Our specialists will then go ahead and make the arrangements for your trip.

Whichever style of trip you book, if something then turns out differently than expected, for example if a hotel happens not to have availability for your dates, we will work to deal with the problem, for example by suggesting a suitable alternative at similar cost, or by re-sequencing the itinerary. It's all part of the service.

■ Booking a small group holiday The dates for our 'Chile Odyssey' and other small group trips are shown in the insert with this brochure and online at www.geodyssey.co.uk/groups. Just call us to talk things through, reserve your place and book your flights.

Your financial protection

# We protect ALL our customers

The air holiday packages in this brochure are ATOL protected by the Civil Aviation Authority. Our ATOL number is 5292.

ATOL protection extends primarily to holiday arrangements that include air travel for customers who book and pay in the UK.

Geodyssey also provides equivalent financial protection for customers who do not buy flights from us and for customers who book and pay from outside the UK. For more information please visit our website at www. geodyssey.co.uk/protection.

# **Hotel Grades**

MID-RANGE A good standard option. Comfortable and pleasant but with few frills and a price to suit the cost-conscious traveller. Guest bedrooms all have private bathrooms as a minimum.

MID-PLUS A slightly higher value hotel, often with more character or a distinctive feature to differentiate it in the higher

UPPER RANGE A notch or two up from the mid-range categories and a really special level of accommodation to stay at.

TOP RANGE At the top end of what is available and a memorable place to stay that in many instances justifies your visit to the area





























# Telephone 020 7281 7788

www.geodyssey.co.uk

enquiries@geodyssey.co.uk

116 Tollington Park, London N4 3RB, England